CLIMATE CHANGE AND SECURITY IN CENTRAL ASIA



THE REPUBLIC OF KAZAKHSTAN, THE KYRGYZ REPUBLIC, THE REPUBLIC OF TAJIKISTAN, TURKMENISTAN AND THE REPUBLIC OF UZBEKISTAN

Regional Assessment



PROJECT CO-ORDINATION

Christine Kitzler, Dana Bogdan (OSCE)

ASSESSMENT CO-ORDINATION

Harald Egerer, Pier Carlo Sandei, Filippo Montalbetti (UN Environment), Valentin Yemelin (GRID-Arendal)

LEAD AUTHORS

Viktor Novikov (Zoï Environment Network), Charles Kelly (Consultant UNDP)

CONTRIBUTORS AND REVIEWERS

Nickolai Denisov, Lesya Nikolayeva, Elena Arkhipova (Zoï Environment Network) Natalia Alexeeva, Marika Palosaari, Mahir Aliyev (UN Environment) Stanislav Kim (UNDP) Jenniver Sehring (OSCE)

Participants in the national consultations that took place in the countries of Central Asia in 2014-2015 commented and contributed to the regional assessment. The pre-final version of the regional assessment was widely discussed and approved during the ENVSEC Regional Consultation Meeting on Climate Change and Security in Central Asia (20-21 January 2016, Bishkek, Kyrgyz Republic).

EDITING BY

Geoff Hughes (Zoï Environment Network)

VISUALS BY

Matthias Beilstein (Zoï Environment Network)

The European Union (EU) through its Instrument for Stability has provided support to the Environment and Security (ENVSEC) Initiative for contributing to regional stability through transboundary co-operation on adaptation to the consequences of climate change. Within the framework of the project Climate Change and Security in Eastern Europe, Central Asia and the Southern Caucasus under the Environmental and Security Initiative (ENVSEC), one of the four main activities attempted to identify and map climate change and security risks in Eastern Europe, Central Asia and the South Caucasus in a participatory way. The conclusions of that effort are presented in the respective regional reports.

The Austrian Development Agency (ADA) has co-funded the project by providing financial resources for the project activities in the pilot region in the Dniester River Basin. Moreover, the ENVSEC initiative partners the Organization for Security and Co-operation in Europe (OSCE), the United Nations Development Programme (UNDP), UN Environment, the United Nations Economic Commission for Europe (UNECE) and the Regional Environmental Centre for Central and Eastern Europe (REC) contributed their own resources to the implementation of this project.

The views expressed in this publication do not necessarily reflect the views of the ENVSEC partner organizations, their donors or the participating States.

The contents of this publication, the views, the opinions, findings, interpretations and conclusions expressed herein are those of the authors and do not necessarily reflect the official position of the partner organizations or of their participating States. Although partner organizations have invested the utmost care in its preparation, no liability can be accepted for the accuracy and completeness of any information, instructions and advice provided, or for misprints.

The designations employed and the presentation of material in this publication do not imply the expression of any opinion on the part of the partner organizations concerning the legal status of any country, territory, city or area of its authority, or delineation of its frontiers and boundaries. No claims can be made against the partner organizations with respect to potential consequences from the reliance on information or conclusions contained in this publication.

We regret any errors or omissions that may unwittingly have been made.

The Government of the Republic of Uzbekistan does not associate with the preparation of the regional assessment, including the information, positions and conclusions highlighted in the regional assessment, with national policy, processes and priorities.



The Environment and Security Initiative (ENVSEC)

The Environment and Security Initiative (ENVSEC) is a partnership of five international organizations – the Organization for Security and Co-operation in Europe (OSCE), UN Environment (UNEP), United Nations Development Programme (UNDP), United Nations Economic Commission for Europe (UNECE) and the Regional Environmental Centre for Central and Eastern Europe (REC) – with specialized, but complementary mandates and expertise, that provides an integrated response to environment and security challenges. The tf ENVSEC is to contribute to the reduction of environment and security risks through strengthened co-operation among and within countries in four regions: Central Asia, Eastern Europe, Southern Caucasus, and South-Eastern Europe.

The Environment and Security Initiative (ENVSEC) as a platform for co-operation provides multi-stakeholder environment and security assessments and facilitates joint action to reduce tensions and increase co-operation between groups and countries. Detailed information on ENVSEC is available at www.envsec.org

The assessments herein rely on the most recent statistical data available, while the recommendations take into account the latest developments and trends.

TABLE OF CONTENTS

ABBREVIATIONS AND ACRONYMS	7	3. CLIMATE CHANGE IN THE REGION
GLOSSARY OF TERMS	8	3.1. Trends
SUMMARY	10	3.2. Scenarios
1. METHODOLOGY	12	3.3. Extreme events: Dynamics and projections
1.1. Phase 1: Desk studies	14	3.4. Slow onset events: Dynamics and projections
1.1.1. Survey of underlying political, socioeconomic and environmental conditions	14	4. CLIMATE HAZARDS AND STRESSORS
1.1.2. Current and projected climate change	14	4.1. Flooding and related hazards
1.1.3. Climate hazards and stressors	14	4.2. Droughts
1.1.4. Impact and vulnerability assessment	14	4.3. Extreme weather events: Heatwaves, cold waves, hailstorms and
1.1.5. Climate change and security hotspots	15	4.4. Changes in the hydrologic cycle
1.2. Phase 2: National and regional consultations	16	4.5. Region-specific hazards: Avalanches and glacial flooding
1.3. Phase 3: Joint analysis	17	4.5.1. Avalanches
1.4. A note on the limitations of the methodology	17	4.5.2. Glacial lake outburst and retreating glacier floods
2. EXISTING POLITICAL, SOCIOECONOMIC AND ENVIRONMENTAL CONDITIONS	18	5. ASSESSMENT OF CLIMATE CHANGE AND SECURITY IMP
2.1. The geopolitical situation and broad security influences	18	5.1. Structural, socioeconomic and environmental consequences of c
2.2 Climate change politics and mainstreaming	23	5.1.1. Changes in human and livelihood security
2.3. Governance	24	5.1.2. Additional pressures and competition over scarce nat
2.4. Social dynamics	24	5.1.3. Changes in agricultural productivity and food security
2.4.1. Socioeconomic migration	26	5.1.4. Economic changes
2.4.2. Urbanization	26	5.1.5. Social tensions
2.4.3. Environmental migration	27	5.1.6. Infrastructure vulnerability
2.4.4. Religion	27	5.1.7. Changes in the spread of diseases
2.4.5. Education	27	5.1.8. Changes in income and poverty
2.4.6. Poverty and welfare	27	5.1.9. Changes in migration
2.5. The economic situation	28	5.2. Adaptive capacity
2.6. The availability and condition of natural resources	29	5.2.1. Financial capacity
2.7. Agriculture and food security	31	5.2.2. Institutional capacity
2.8. Energy production and security	33	5.2.3. Regional processes
2.9. Water-agriculture-energy nexus	35	5.2.4. Resilience
2.10. Critical infrastructure	36	5.2.5. National climate change policies and plans

	38
	38
	41
	41
	42
	44
	44
	45
s and dust storms	45
	46
	46
	46
5	46
IMPLICATIONS AND VULNERABILITY	48
of climate change	48
	48
e natural resources	49
curity	50
	50
	51
	51
	52
	52
	52
	52
	52
	53
	54
	55
	56

RMCCA

UNECE UNEP

UNFCCC WGI

WMO

TAPI UNDP

6. CLIMATE CHANGE AND SECURITY HOTSPOTS	58	AR-5	IPCC Fifth Assessment Report
6.1. Regional/transboundary hotspots	58	CAIAG	Central Asia Institute of Applied Geosciences
6.1.1. Densely populated areas	60	CAMP4ASB	Climate Adaptation and Mitigation Program for the
6.1.2. Remote areas on the Afghan border	63	CAREC	Regional Environmental Centre of Central Asia
6.1.3. High mountain areas	63	CBD	Convention on Biological Diversity
6.1.4. Central Asia breadbasket	64	CDM	Clean Development Mechanism
6.1.5. The Amu Darya river basin	65	CIS	Commonwealth of Independent States
6.1.6. The Syr Darya river basin	66	COP21	Twenty-first session of the Conference of the Part
6.1.7. The Zarafshan river basin	67	CSTO	Collective Security Treaty Organization
6.1.8. The Ili River and Balkhash Lake	68	ECO	Economic Co-operation Organization
6.1.9. The Chu and Talas river basin	70	EEU	Eurasian Economic Union
6.1.10. The Caspian Sea and coastline	71	ENVSEC	Environment and Security Initiative
6.1.11. The Aral Sea and coastline	72	EU	European Union
6.2. National overviews of climate and security issues	73	FAO	Food and Agriculture Organization of the United N
6.2.1. Kazakhstan	73	GCF	Green Climate Fund
6.2.2. Kyrgyzstan	74	GDP	Gross Domestic Product
6.2.3. Tajikistan	76	GEF	Global Environment Facility
6.2.4. Turkmenistan	77	GLOF	Glacial Lake Outburst Flood
6.2.5. Uzbekistan	79	ICSD	Interstate Commission for Sustainable Developme
7. CONCLUSIONS AND RECOMMENDATIONS	86	ICWC	Interstate Commission on Water Co-ordination
		IFAS	International Fund for Saving the Aral Sea
REFERENCES	94	IPCC	Intergovernmental Panel on Climate Change
LIST OF VISUALS	102	MODIS	Moderate Resolution Imaging Spectroradiometer
		NASA	National Aeronautics and Space Administration
		NATO	North Atlantic Treaty Organization
		NEACC	North Eurasia Climate Centre
		NGO	Non-Governmental Organization
		OSCE	Organization for Security and Co-operation in Eur
		PPCR	Pilot Program for Climate Resilience
		REC	Regional Environmental Centre for Central and E

he Aral Sea Basin

arties to the UNFCCC

Nations

ment

urope

Eastern Europe

Turkmenistan, Afghanistan, Pakistan, India pipeline

Regional Mountain Centre of Central Asia

United Nations Development Programme

Worldwide Governance Indicators

World Meteorological Organization

UN Environment

United Nations Economic Commission for Europe

United Nations Framework Convention on Climate Change

Source: Except where noted, definitions come from IPCC, 2014: Annex II: Glossary [Mach, K.J., S. Planton and C. von Stechow (eds.)]. In: Climate Change 2014: Synthesis Report. Contribution of Working Groups I, II and III to the Fifth Assessment Report of the Intergovernmental Panel on Climate Change [Core Writing Team, R.K. Pachauri and L.A. Meyer (eds.)]. IPCC, Geneva, Switzerland, pp. 117-130.

Adaptation	The process of adjustment to actual or expected climate and its effects.	Resilience The capacity of social, economi disturbance, responding or reorg		
Adaptive capacity	The ability of systems, institutions, humans and other organisms to adjust to potential damage, to take advantage of opportunities, or to respond to consequences.		while also maintaining the capacity for ada	
Afforestation	Planting of new forests on lands that historically have not contained forests.	Risk	The potential for consequences where sor recognizing the diversity of values.	
Biodiversity	The variability among living organisms from terrestrial, marine and other ecosystems.	Sensitivity	In IPCC reports, equilibrium climate sensitiv	
Deforestation	Conversion of forest to non-forest.		annual global mean surface temperature f (CO2) concentration.	
Drought	A period of abnormally dry weather long enough to cause a serious hydrological imbalance.	Vulnerability	The propensity or predisposition to be adve	
Ecosystem	An ecosystem is a functional unit consisting of living organisms, their non-living environment and the interactions within and between them.	Water security	The capacity of a population to safeguard for sustaining livelihoods, human well-bei	
Ecosystem approach	The ecosystem approach is a strategy for the integrated management of land, water and living resources that promotes conservation and sustainable use in an equitable way. [CBD]	water-borne pollution and wa political stability. [UN-Water]		
Energy intensity	The ratio of energy use to economic or physical output.			
Energy security	The goal of a given country, or the global community as a whole, to maintain an adequate, stable and predictable energy supply.			
Extreme weather event	An extreme weather event is an event that is rare at a particular place and time of year.			
Food security	A state that prevails when people have secure access to sufficient amounts of safe and nutritious food for normal growth, development and an active and healthy life.			

Hazard The potential occurrence of a natural or human-induced physical event or trend or physical impact that may cause loss of life, injury, or other health impacts, as well as damage and loss to property, infrastructure, livelihoods, service provision, ecosystems and environmental resources.

 Heatwave
 A period of abnormally and uncomfortably hot weather.

 Permafrost
 Ground (soil or rock and included ice and organic material) that remains at or below 0°C for at least two consecutive years.

Reforestation Planting of forests on lands that have previously contained forests but that have been converted to some other use.

8 Climate Change and Security in Central Asia – Regional Assessment Report

environmental systems to cope with a hazardous event or trend or in ways that maintain their essential function, identity and structure, adaptation, learning and transformation.

something of value is at stake and where the outcome is uncertain,

sitivity (units: °C) refers to the equilibrium (steady state) change in the re following a doubling of the atmospheric equivalent carbon dioxide

dversely affected.

d sustainable access to adequate quantities of acceptable quality water eing, and socioeconomic development, for ensuring protection against disasters, and for preserving ecosystems in a climate of peace and At present, nowhere in Central Asia does the concern about climate change as a multiplier of insecurity rise to the level of alarm, but the situations in the mountains and densely populated areas, as well as in the southern borders of Central Asia, warrant ongoing attention.

The Pamir and Tien Shan Mountains – with the Ferghana Valley in between – are geopolitically volatile areas where socioeconomic insecurity has been an inherent part of life for many years. The mountains are particularly vulnerable to climate change: melting glaciers and permafrost disrupt water regimes and threaten ecosystems. Natural disasters are more prevalent and more damaging in the mountains. And mountain dwellers endure greater poverty and isolation than lowlanders.

Retreating glaciers, melting permafrost and disruptions in precipitation and snow melt patterns change the hydrology of mountain rivers. Water deficits and changes in river regimes are likely to increase the energy insecurity in the mountain areas dependent on hydropower and the food insecurity in the lowlands dependent on water for irrigation. In dry and low-water years, competition for pastures and local water resources increases, and water diversions that disadvantage others may lead to high tensions.

The near-term projected climate change impacts in densely populated areas are no more than a moderate concern, but many people are at risk of food insecurity and the effects of heatwaves, especially in places with competition for natural resources. Large-scale labor migration, predominantly male and working-age youth, increases the stress on the women, children and elderly who stay behind and are exposed to crop failures, extreme weather and natural disasters.

The region's abundant natural resources are unequally distributed: Kyrgyzstan and Tajikistan have large quantities of water, stored in mountain glaciers, Turkmenistan and Uzbekistan have huge oil and gas deposits and Kazakhstan is rich in coal, metals and minerals. Wealth in these countries is also unevenly distributed, and poverty remains widespread in Kyrgyzstan and Tajikistan.

The analysis of trends and projections regarding the relationship between climate change and security in Central Asia reveals the following environmental and socioeconomic conditions:

- Growth in oil, gas and coal production and use, as well as an increase in industrial and municipal waste is adding to greenhouse gas emissions and stress for ecosystems
- · The overall energy efficiency of the economies of all countries is growing
- The population of the region continues to grow, including in the densely populated areas, and the proportion of young
 people remains high with high levels of unemployment
- In Kyrgyzstan and Tajikistan, labour migration has been one of the key sources of improving family well-being
- Episodes of instability and civil unrest have undermined socioeconomic development in mountain countries and in isolated enclaves, border areas, and distant or densely populated multi-ethnic provinces
- The situation in Afghanistan raises concerns about threats to security for all the countries of Central Asia, and climate change further destabilizes the situation
- The insurance, health and social support systems neglect the problems caused by climate, and children, pregnant women and the elderly are the most vulnerable
- Decision-making related to water management, energy production and food supplies does not yet sufficiently consider climate change
- Prediction tools for weather, farming and meteorological conditions and river flows lag behind the growing needs of the population

Food and energy security is largely determined by weather and climate factors. And in Central Asia, water is a key natural resource and water security is a priority, especially in cases of transboundary water resources.

The climate change implications for human security are likely to become more prevalent over time.

Heatwaves, droughts and forest and grassland fires in Kazakhstan have inflicted significant economic losses over the last years, especially in the northern parts of the country, a grain supplier for many countries. Kazakhstan has ambitious environmental and climate plans, and has devoted substantial budget resources to modernization, introduction of a green economy and development of an emissions trading system. One of the economic driving forces is the oil and gas sector, which operates mainly near the Caspian Sea, where fluctuations in sea levels and adverse weather and climate can negatively influence production and environmental security.

Most of Kyrgyzstan is mountainous and the regional climate projections call for higher temperatures, melting of glaciers and permafrost, and significant changes in ecosystems. Against this background, the country is addressing climate change in a serious and responsible manner, and taking measures to adapt to climate change as a leader in mountain ecosystem research and conservation. In the recent past, the country was shaken by revolutions and unrest, which were also linked to problems associated with the availability and use of natural resources and energy.

Tajikistan's situation is a composite of the main regional themes – the impacts of climate change and extreme weather in mountainous and densely populated areas, and cross-border tensions related to water resources and energy development, complicated by poverty. The southern areas of the country are particularly susceptible to climate change and extreme weather conditions, and proximity to unstable Afghanistan is an ongoing national security concern. Nevertheless, Tajikistan has become a pioneer in incorporating climate change considerations into economic planning, in linking investments to long-term climate effects and in recognizing the connections between climate resiliency and economic security.

Most of Turkmenistan's water comes from upstream states, and any reduction in water will make the country more vulnerable. But the country takes climate change seriously at the highest political levels, and has recently demonstrated leadership in the region by offering to host a regional centre on climate change adaptation.

Uzbekistan's areas with significant climate change and extreme weather concerns include the populous Ferghana Valley, Kashkadarya Province, the Amu Darya delta and the ancient oasis in the Zarafshan River basin. The country has worked with donors and invested budget resources in reforms in the agriculture and water sectors. These investments improve climate resilience, and Uzbekistan has been a leader in developing solar energy in the Central Asia region as well.

All of the hotspots identified in this study are regional/transboundary hotspots:

- Densely populated areas
- · Remote areas on the Afghan border
- High mountain areas
- Central Asia breadbasket
- The Amu Darya River
- The Syr Darya River
- The Zarafshan River
- The Ili River and Balkhash Lake
- The Chu and Talas Rivers
- The Caspian Sea and coastline
- The Aral Sea and coastline

This study recommends that the Governments of the Central Asian countries take swift actions from the local to the regional level to tackle the impacts of climate change and the implications for security. Some of the proposed areas of intervention, including those matching the priorities of the Environment and Security Initiative, will need strengthened regional co-operation as well as more consistent and targeted international support. The overall goals of the climate change and security assessment are to identify and explain how climate change may exacerbate threats to security, and to propose effective measures in response. Achieving these goals requires a clear understanding of the current political, socioeconomic. and environmental conditions. trends and driving forces. These are likely to vary across the countries in a region, and may vary significantly within countries or transboundary ecosystems. The comprehensive survey of these underlying factors is therefore an important element of the climate change and security assessment, and is based on an examination of the publications and routine reporting of national, regional and international organizations, and on academic studies and journal articles.

An understanding of how climate change may affect political. socioeconomic. and environmental conditions depends in part on an understanding of current and projected climate change, and entails the identification and analysis of the effects of rising and extreme temperatures, changing precipitation patterns and extreme weather on resources and livelihoods, and on security. The most recent Intergovernmental Panel on Climate Change (IPCC) reports, the countries' national communications to the United Nations Framework Convention on Climate Change (UNFCCC), other country or river basin studies and inputs from multistakeholder consultations all inform this analysis.

The assessment of the effects of climate change on vulnerability focuses on security implications, and identifies how the hazards related to climate change, in combination with other cumulative pressures, may affect the environmental, socioeconomic and political conditions, and how these changed conditions may affect security and stability within and across borders. This assessment necessarily includes a consideration of the climate change adaptation capacity and resilience of governments, institutions and key sectors. It also examines how climate change and the other pressures play out in socioeconomic and environmental terms at the local, national and regional levels.

The definition of "security" in the context of climate change keeps evolving over time much like the Intergovernmental Panel on Climate Change definition of "vulnerability". These modifications of the meanings of the terms do not indicate loose usage but rather the refinements of understanding of the complex relationships among the many contributing factors, and the respective points of view of the agencies and institutions conducting assessments. A sampling of definitions demonstrates how different organizations have grappled with the security terms relevant in the context of climate change and security assessment.

The Food and Agriculture Organization of the United Nations (FAO) noted in a 2002 report that "food security" is a flexible concept, and that some 200 definitions have appeared in the literature. In 1996, the World Food Summit determined that food security existed, "when all people at all times have access to sufficient, safe, nutritious food to maintain a healthy and active life". The IPCC defines the term as. "A state that prevails when people have secure access to sufficient amounts of safe and nutritious food for normal growth, development and an active and healthy life."

In a 2009 statement, the World Economic Forum defined "water security" as. "the gossamer that links together the web of food, energy, climate, economic growth and human security challenges that the world economy faces over the next two decades". UN-Water provides a comprehensive definition of water security: "the capacity of a population to safeguard sustainable access to adequate quantities of acceptable quality water for sustaining livelihoods, human well-being, and socioeconomic development, for ensuring protection against water-borne pollution and water-related disasters, and for preserving ecosystems in a climate of peace and political stability."

A 2011 Brookings Institution paper notes that, "Although there is a vast literature and much discussion about what constitutes 'energy security', there is no consensus on a definition," but asserts that, "At the most basic level, energy security means having access to the requisite volumes of energy at affordable prices." The International Energy Agency expands on this definition to include the concept of uninterrupted availability of energy sources, and distinguishes between long-term and short-term security. The former "mainly deals with timely investments to supply energy in line with economic developments and environmental needs", while the latter "focuses on the ability of the energy system to react promptly to sudden changes in the supply-demand balance." In the IPCC definition, energy security is, "The goal of a given country, or the global community as a whole, to maintain an adequate, stable and predictable energy supply."

Other categories of security include personal, physical, human, national and others, each with their own range of definitions and applications. In the consideration of potential climate threats to security, the assessments strive to be as 3. Limited ability of societies, communities or social-ecologexplicit as possible about the nature of the security at risk. ical systems to cope with and to build adaptive capacities to reduce or limit the adverse consequences of climate-related The approach used during the climate change and security hazards. Coping and adaptive capacities are part of the forassessments follows the Environment and Security Initiamula that determines vulnerability. While coping describes tive general approach for developing integrated climate vulactions taken within existing constraints to protect the curnerability assessments and consists of three phases: rent system and institutional settings, adaptation is a continuous process which encompasses learning and change of 1. Desk studies: Conducting desk studies and developthe system exposed - including changes of rule systems or ing a preliminary assessment of the main climate-security modes of governance. Severe limits of coping and adaptaimplications and sites in the project countries of a region tion provide criteria for defining a vulnerability as key, since they are core factors that increase vulnerability.

2. National and regional consultations: Holding national

and regional multi-stakeholder consultations based on the 4. Persistence of vulnerable conditions and degree of irredesk studies and preliminary assessment reports versibility of consequences. Vulnerabilities are considered key when they are persistent and difficult to alter. This is particularly the case when the susceptibility is high and 3. Joint analysis: Preparing regional a joint analysis, a final assessment report and a visual synthesis of climate coping and adaptive capacities are very low due to condichange-security issues and hotspots, and communicattions that are hard to change. Irreversible degradation of ing climate change and security implications and areas of ecosystems, chronic poverty and marginalization, and inseconcern, priorities and recommendations to policymakers, cure land tenure arrangements are drivers of vulnerability state institutions and the public that in combination with climatic hazards determine risks which often persist over decades. In this way, communi-The vulnerability assessment also considers the adaptive ties or social-ecological systems (e.g. coastal communities capacity of the countries and the region as a whole, and dependent on fishing or mountain communities dependent may include an evalution of financial and institutional caon specific soil conditions) may reach a tipping point that pacities and of regional co-operation processes. The IPCC would cause a partial or full collapse of the system. Inability applies five criteria for assessing vulnerability which are to replace such a system or compensate for potential and listed below: actual losses and damages is a critical criterion for determining what is "key".

1. Exposure of a society, community, or social-ecological system to climatic stressors. If a system is not at present 5. Presence of conditions that make societies highly susnor in the future exposed to hazardous climatic trends or ceptible to cumulative stressors in complex and multipleevents, its vulnerability to such hazards is not relevant in interacting systems. Conditions that make communities or the current context. social-ecological systems highly susceptible to the imposition of additional climatic hazards or that impinge upon their ability to cope and adapt, such as violent conflicts are considered under this criteria. Also, the critical dependence of societies on highly interdependent infrastructures (e.g. power supply [or] transport) leads to key vulnerabilities [in] systems where capacity to adapt is low.

2. Importance of the vulnerable system(s). Views on the importance of different aspects of societies or ecosystems can vary across regions and cultures. However, the identification of key vulnerabilities is less subjective when it involves characteristics that are crucial for the survival of societies or communities or social-ecological systems exposed to climatic hazards. Defining key vulnerabilities These IPCC criteria provide guidance on how to evaluate in the context of particular societal groups or ecosystem the relative importance of various areas of vulnerability. The services also takes into account the conditions that make ENVSEC climate change and security assessment considthese population groups or ecosystems highly vulnerable, ers these criteria in defining the corresponding vulnerable such as processes of social marginalization or the degraareas (climate change and security hotspots) and the condation of ecosystems. text-specific implications for security.

1.1. Phase 1: Desk studies

The desk studies consider the underlying political, socioeconomic and environmental conditions: the current and projected climate change; the climate hazards and stressors; and the impact of climate change in the context of the vulnerability of specific places in the region. The desk studies culminate in the identification of climate change and security hotspots.

1.1.1. Survey of underlying political. socioeconomic and environmental conditions

A comprehensive survey of the underlying socioeconomic. political and environmental conditions in the countries and the region as a whole entails the examination and description of the range of factors that may influence the interplay of climate and security. These factors include the following:

- The geopolitical situation and broad security influences
- · Climate change politics and mainstreaming
- Governance
- Social dynamics
- The economic situation
- · The availability and condition of natural resources
- Agriculture and food security
- Energy production and security
- The water-agriculture-energy nexus
- Critical infrastructure

1.1.2. Current and projected climate change

The relationships between rising global temperatures and a host of secondary effects are increasingly well understood. Climate trends and projections are available at the global, regional, national and sometimes local levels. Such trends and projections usually consider the following:

- Average annual and seasonal temperature
- Number of hot days and nights
- Frequency of heatwaves
- Average annual and seasonal precipitation
- Number of days above and below precipitation thresholds
- Number of extreme weather events

Among the reliable sources of climate information are the following:

- · Intergovernmental Panel on Climate Change publications, including special reports and the parts of the Fifth Assessment Report published in 2013-2014, and international online resources with climate data and climate change models
- · National communications to the United Nations Framework Convention on Climate Change

- Country statements, positions and presentations
- · National policies, programmes and plans related to environmental issues, natural resources and adaptation to climate change
- Official data from international organizations
- Peer-reviewed international research

An understanding of the climate trends and projections for a country and a region provided the basis for the analysis of climate change hazards and risks in this study, and for the analysis of likely regional consequences on security.

1.1.3. Climate hazards and stressors

The identification and analysis of hazards resulting from climate change is an essential step in the climate change and security assessment. Some of these hazards come in the form of sudden events, and some arise slowly over time. The long-term effects of rising temperatures and disrupted precipitation patterns may diminish pastures, interfere with irrigated and rain-fed agriculture and energy production, change sea levels and compromise human health. For either sudden or slow onset effects, the hazard analysis considers the potential environmental, socioeconomic and political consequences of these hazards. The array of hazards under consideration included the following:

- Melting glaciers and the formation of potentially dangerous glacial lakes
- · Floods, flash floods and other climate-related disasters
- · Sea-level rise and enhanced coastal flooding
- Desertification and loss of usable land
- Hailstorms, cold waves, dust storms
- Droughts and heatwaves
- Wildfires
- · Changes in the hydrologic cycle; too much and too little water; major seasonal shifts
- · More frequent and severe extreme weather events

1.1.4. Impact and vulnerability assessment

The analysis of the role of climate change as an additional stressor examines how natural hazards caused or intensified by climate change may affect the existing environmental, socioeconomic and political conditions. It considers the likelihood of the climate risk and the potential exposure to hazards, and explores the implications for security.

Some of the relationships are fairly straightforward, and some are highly complex. Floods or extreme cold waves, for example, may cause immediate human and economic losses, may trigger an energy or food crisis and may threaten livelihoods. Changes in the hydrologic cycle, in contrast, may cause environmental degradation over time with repercussions for the economy and food and power production for a growing population in the coming years. The security implications may be far-reaching and complicated by other factors.

The levels of identified risks are likely to rise over time, Loss of land and cultural and natural heritage especially in the absence of adaptation, and therefore the timeframe for the analysis is an important factor in the vul-According to the IPCC definitions, a hazard is "the potential nerability assessment. The IPCC Fifth Assessment Report occurrence of a natural or human-induced physical event uses three distinct time frames - the present, near term or trend or physical impact that may cause loss of life, in-(2030-2040) and long term (2080-2100) – in its evaluation iury, or other health impacts, as well as damage and loss to of climate risks. By taking a similar approach, this assessproperty, infrastructure, livelihoods, service provision, ecoment aims to help alert policymakers to the prospect that a systems, and environmental resources" and vulnerability low-level present risk has the potential of becoming a highis "the presence of people, livelihoods, species or ecosyslevel long-term risk, even when long-term projections of the tems, environmental functions, services, and resources. underlying security conditions may not be feasible. infrastructure, or economic, social, or cultural assets in places and settings that could be adversely affected." In The IPCC describes risk as "The potential for consequencranking risks, the IPCC considers the hazard and the vules where something of value is at stake and where the outnerability of the exposed society or systems, and applies come is uncertain, recognizing the diversity of values." In the following criteria:

its enumeration of key climate-related risks, the IPCC offers descriptions, including the following:

- · Systemic risks due to extreme weather events leading timina · Irreversibility and persistence of conditions that deterto breakdown of infrastructure networks and critical services such as electricity, water supply, and health and mine risks emergency services Limited ability to reduce the magnitude and frequency or
- Risk of mortality and morbidity during periods of extreme other characteristics of hazardous climatic events and heat, particularly for vulnerable populations and those trends and the vulnerability of societies and social-ecoworking outdoors in urban or rural areas logical systems exposed
- · Risk of food insecurity and the breakdown of food systems linked to warming, drought, flooding, and precipitation variability and extremes, particularly for poorer populations
- · Risk of loss of rural livelihoods and income due to insufficient access to drinking and irrigation water and reduced agricultural productivity.

This assessment considers the structural, socioeconomic and environmental consequences of climate change, and covers a broad range of perceived risks and context-specific security concerns:

- Livelihood insecurity (urban and rural)
- · Human and economic losses
- · Additional pressure and competition over scarce natural resources
- · Seasonal or persistent water shortages and possible energy and water insecurity
- · Damage to infrastructure; industrial safety concerns, including stability of tailings
- Diminished ecosystem services
- · Biodiversity disruptions and possible loss of fish stocks, pastures and genetic resources
- · Increased social tension and conflict
- · Changes in trade patterns and economic impacts
- · Increased rates and wider geographic spread of diseases,

and declines in human health

- · Loss of sources of income and increased poverty or diminished well-being
- · Decreased physical security and possible growth in crime
- · Displacement and increased migration

- Magnitude
- · Probability that significant risks will materialize and their

The examination of climate change as an additional stressor also considers the adaptation capacity of the countries and the region as a whole, and includes evaluations of financial and institutional capacities, regional co-operation processes, resilience and national climate change policies and plans.

1.1.5. Climate change and security hotspots

In this report, climate change and security hotspots are areas with ongoing tensions or environmental concerns where climate change is expected to undermine social or economic stability, threaten infrastructure or livelihoods, or compromise security by exacerbating political or social tensions, conflicts or instability.

Defining climate change and security hotspots

This project identifies and assesses climate change and security hotspots across Eastern Europe, Central Asia and the Southern Caucasus. These hotspots are identifiable in geographic terms, and are characterized by ongoing tensions, environmental concerns or both. In each of these hotspots, climate change through one or more pathways is expected to undermine social or economic patterns, threaten infrastructure or livelihoods, or compromise security by exacerbating political or social tensions, conflicts or instability. Areas with weak institutions or lacking the effective mechanisms for transboundary environmental and security co-operation are especially vulnerable.

The analysis of hotspots, which has been discussed with stakeholders in the countries during several consultations, recognizes the value of natural resources both economically and in terms of security, and considers the tensions associated with the value of resources. Such tensions may arise from criminal activity conflicting with legitimate uses or from questions of who can use a resource, and how. How climate change may affect these situations is of particular interest.

The identification of hotspots started with a review and analysis of existing information on environmentally sensitive areas. The sources included the Environment and Security Initiative assessments in the region, national communications, international studies on climate change and security and interviews with national and regional experts. Stakeholders at national and regional consultations reviewed the initial designations, and refined the assessments.

The hotspots included here reflect the judgement of the project analysts and the stakeholders, informed by the following considerations:

- Existing or prospective vulnerability to climate change
- Existing instability or security risks
- Analytical conclusions regarding the connections between climate change and security
- Other existing political, socioeconomic and environmental factors

1.2. Phase 2: National and regional consultations

A series of multi-stakeholder national meetings in each of the five Central Asian countries to discuss and complement the preliminary findings of the assessment followed a participatory approach that ensured that the voices of keystakeholders including CSO representatives were heard. The participants in the meeting comprised experts from various ministries or other national institutions, academia, non-governmental, regional or international organizations.

Work sessions in the meetings focused on country-specific issues raised by background papers and expert presentations. Discussions concentrated on the relationship between climate change and security, and on how that relationship is playing out in the country.

Participatory mapping exercises supported the identification of vulnerable areas. The perception of risk from the country perspective is an integral part of this determination, as are national political sensitivities. The participatory mapping process accounts for these national views in a way that a vulnerability assessment based on a desk study alone cannot.

The regional consultations brought together experts from the region as well as policymakers and representatives of

the ENVSEC organizations. These consultations attempted to reconcile national perceptions of climate change across the region, and to identify regional commonalities and differences. The goals were to try to reach agreement on what the problems are, to combine the national assessments into a regional synthesis assessment and to identify the issues that require a regional approach.

An ENVSEC regional co-ordination meeting for Central Asia took place on October 6, 2015, in Bishkek, Kyrgyzstan, and was hosted by the Government of Kyrgyzstan and UNDP. Participants, representing Kazakhstan, Kyrgyzstan, Tajikistan, Turkmenistan and Uzbekistan, including Governments, representatives of civil society, academia and ENVS-EC partner agencies (UNDP, UN Environment, OSCE, and UNECE) attended and actively participated in the meeting.

During this meeting priorities for future regional co-operation and partnerships within and beyond the ENVSEC platform to enhance work in the area of environment and security, disaster risk reduction as well as climate change and related areas were discussed. The outcomes of this meeting are partly reflected in this assessment as well.

1.3. Phase 3: Joint analysis

In developing the regional synthesis report based on knowledge, practitioner expertise and available technolothe preliminary assessment and the multi-stakeholder gies: incorporates the national concerns expressed by the consultations. ENVSEC takes account of international countries; and seeks a regional consensus on hotspots.

1.4. A note on the limitations of the methodology

The assessments here rely heavily on the available data In addition, identifying geographic hotspots in some areas and on the findings of assessments or studies conducted by and presenting the security implications in a neutral manother organizations and institutions. Where possible, national ner can sometimes be a challenge for the international stakeholders verified the data during the consultation procommunity. In this regard the climate change and security cess. Climate change and security risks are based in part on assessment may not report fully on the details of those reperceptions and on climate change scenarios, both of which gions that are experiencing protracted conflicts or that are tend to be uncertain. The analyses may be limited by weakvery sensitive about certain areas, issues or resources. nesses in the data and uncertainty in the projections.

This chapter surveys the underlying socioeconomic, politi- region as a whole, and examines the range of factors that cal and environmental conditions in the countries and the may influence the interplay of climate change and security.

2.1. The geopolitical situation and broad security influences

The decline of the Soviet era and the beginning of independence in Central Asia featured significant socioeconomic changes, social protests and sporadic outbreaks of local riots and violence throughout the region, including the wellknown disturbances in the Ferghana Valley in 1989, 1990, 2005 and 2010. Episodic tensions and clashes have continued in some near-border locations, especially in enclaves. Among the countries of Central Asia, Turkmenistan has alone avoided episodes of domestic and regional insecurity both recently and over the years since independence. All of the other countries have experienced violence ignited by various factors, extremist attacks and other unrest.


Most of the instability has occurred in the mountainous countries, including civil war in Tajikistan and successive revolutions in Kyrgyzstan accompanied by violence and un-

rest. These regions are the sources of most of the water available downstream in the Syr Darya, Amu Darya, Zarafshan and Chu-Talas Rivers. To some extent, instability in these countries could affect the management of water resources. Some social disturbances have occurred in relation to the energy and mining sectors near the Caspian Sea area of Kazakhstan and in Kyrgyzstan.

With independence came rising sensitivities related to national boundaries and the development of more border restrictions - customs, immigration and security checkpoints. The installation of border fortifications and physical borders constrained the movement of goods and people, and resulted in an increase in border incidents. In some areas, barbed wire or border trenches separate friendly states. Figure 1 shows the locations of valuable natural resources and conflicts.



Valuable natural resources and conflicts



3

M

MO

3

0

~ M

Suspected routes of drug smuggling

International borders

Disputed borders

Geopolitically unstable areas

Kyrgyzstan: local resistance to mining across the country

200 km

Map produced by ZOÏ Environment Network, August 2016

Central Asia's neighbours – Russia, China, Afghanistan and Iran - all potentially affect the political, economic, environmental and security conditions in the region. Each of the countries has its own security agenda, and border control and terrorism are prominent concerns. Russia and the countries of Central Asia have common military security interests,

but after the fall of the Soviet Union. Russia gradually reduced its presence and military assistance along the Afghan border. Recently, the role of the Russian military forces increased in relative importance. Figure 2 provides a graphical depiction of the regional influences at work in Central Asia.

COMMONWEALTH OF INDEPENDENT STATES FREE TRADE AREA **RUSSIA** CHINA ABOUR MIGRATION SECURITY SUPPORT FROM CENTRAL ASIA MARKETS/TRADE/INVESTMENTS SIGNIFICANT ENERGY LOBBY • ₽ • LAND LEASE AND ¥ CROP PRODUCTION KAZAKHSTAN INVESTMENTS IN ENERGY AND MINING İİİİİ LABOUR MIGRATION TO CENTRAL ASIA **CASPIAN SEA KYRGYZSTAN** COAL TECHNOLOGY BIO-RESOURCES WEST · UZBEKISTAN TAJIKISTAN • 💽 • NEW ENERGY TECHNOLOGY **URKMENISTAN** DEVELOPMENT SUPPORT INDIA PAKISTAN INVESTMENTS SUPPORT TO SECURIT INSCECURE COMPETITIO NORTHERN AREAS IRAN AFGHANISTAN **ENVIRONMENTAL** SUPPORT / NGO'S 24 ENERGY MARKETS TRADE LIMATE CHANGE CLIMATE CHANG CONTINUED CLIMATE CHANGE **ALTERNATIVE ROUTES** IMPACTS INSECURI IMPACTS

Geopolitical influences on Central Asia in the context of climate change and security Cartogram produced by Zoï Environment Network, August 2016.

Figure 2: Geopolitical influences on Central Asia in the context of climate change and security

In the southern region, three countries of Central Asia -Tajikistan, Uzbekistan and Turkmenistan - border on Af-Eurasianet, 2014). ghanistan. The Afghan side of the 740-kilometer Turkmen-Inadequate security measures along the Afghan border Afghan border lies predominantly in sparsely populated deserts, and has recently experienced a growth of radicalled to increased risks - drug trafficking and the intrusion of ized and extremist groups. Authorities in both countries militants – but joint efforts by the Afghan International Seintend to enhance security in this area. The presence of curity Assistance Force and the Collective Security Treaty rebellious groups (the Islamic Movement of Uzbekistan) in Organization in Tajikistan have improved border security. Drug trafficking and instability in Afghanistan remain probthis area of Afghanistan, where shared ecosystems support local livelihoods, raises the importance of the connection lems in the area (CSTO, 2013). between environment and security. In addition, this area may figure in Turkmenistan's plans to develop gas pipe-According to a recent IPCC assessment. Afghanistan, Iran lines for destinations via Afghanistan to Pakistan and India and other countries of South Asia are likely to experience (TAPI). Border insecurity could jeopardize or delay these dry climate, higher temperatures and poor harvest years, economic developments. In November 2015, the President which in the worst-case scenario may lead to large-scale of Turkmenistan launched the construction of TAPI with displacements (IPCC, 2014). In addition, El Niño effects departure point at the country's largest natural gas field, may cause extreme climate and weather conditions such Galkynysh. The length of TAPI is estimated at 1 800 km as severe drought. with an annual capacity of 33 billion m³ of natural gas. Also in 2015, the leaders of the countries visited each other's Military withdrawals from Afghanistan are likely to create security and stability challenges in the region, especially states and discussed the topics of socioeconomic co-operation and security enhancement. in the countries of southern Central Asia. In addition, some

Uzbekistan maintains high security standards along its 137-kilometre border with Afghanistan on the Amu Darya River, and is capable of preventing the intrusion of militants and illegal migrants from Afghanistan. The countries maintain good co-operation on transport, trade, economic and energy issues, but only limited co-operation on environmental protection, shared water ecosystems and resources, and climate change and extreme events.

The 1 340-kilometre Tajik-Afghan border area, in contrast, is located in the mountains with many villages scattered on both sides of the upper Amu Darya/Panj River, and is a security concern of Central Asia (Zarifi, 2011; CSTO, 2013). Mountain border areas are difficult to control, and over many years some mountains have harboured illegally armed groups. The geographic isolation, high poverty and unemployment rates, high prices, and energy and food insecurity in the mountains create room for social dissatisfaction (University of Central Asia et al., 2012).

CASA 1000, a major project intended to export surplus electricity from Kyrgyzstan and Tajikistan to Afghanistan and Pakistan, is expected to generate significant revenues for the Central Asia countries. This income may enable the In Tajikistan, achieving peace and stability after a period of countries to increase their economic capacity and meet their domestic energy needs, and thus to improve energy internal conflicts in the first years after independence eased social problems and assisted in the reduction of tensions. security. A few transmission lines currently run from Tajik-Inadequate energy and food security remains a priority of istan to northern Afghanistan, but a full-scale connection to the government. Pakistan needs to cross not only high mountains but also insecure areas of Afghanistan and western Pakistan.

In multi-ethnic piedmont regions of the Ferghana Valley, es-Iran's only common border with Central Asia is with Turkpecially in border areas and enclaves, the general tolerance sometimes unravels in the face of the perceived or actual menistan, but Iran participates in Caspian Sea resource inequitable distribution or use of scarce resources. Grievsharing and protection and in trade and energy activities in ances related to the use of local land and water resources the region. With the lifting of sanctions in 2015-2016, Iran give rise to tensions and other hostilities. Fortunately, arguis likely to become a more active player in Central Asia. ments and incidents that have arisen have remained local Iran is the host country for the Secretariat of the Economic

and not escalated into interstate disputes (ENVSEC, 2005;

densely populated areas of India and Pakistan are expected to experience higher temperatures and drier conditions. This added stress could also affect security and stability, especially in areas where tensions already exist, and any resulting economic or political instability could echo in the southern areas of Central Asia, or even in the entire region.

In 2010, Afghanistan and Tajikistan signed a bilateral agreement and, with the assistance of UNECE, OSCE, the Russian Federation and Finland, are taking part in environment protection and hydrological monitoring in the upstream basin of the Amu Darya River. They are improving data sharing and discussing common environmental issues and priorities. Development of similar co-operation between Afghanistan and other Central Asia states could facilitate dialogue and reduce risks.

Co-operation Organization (ECO) – an intergovernmental regional organization of 10 countries extending from Iran and Turkey to Pakistan, and including all Central Asia countries. The purpose of ECO is to promote economic. socioeconomic, technical and cultural co-operation and activities in the core business areas of energy, transport and trade and the organization is increasingly incorporating climate change as a priority in its plans. The organization is taking steps to develop environmental and climate change action plans to mitigate climate change and in March 2015 issued the Safranbolu Declaration on climate change.

China and Russia are both trading and political partners of the countries of Central Asia. Wide-scale calamities related to extreme climate events – heatwaves, droughts and exceptional flooding – along with frequent weather abnormalities and warming in the Arctic region, have defined the public attitude towards climate change. In 2010, severe heatwaves and droughts hit both Russia and Kazakhstan, and in 2012, drought hit Siberia. In the summer of 2013 there was a record flood in the Amur River. Russia is now acknowledging that it needs to consider climate change in planning and preparation for extreme weather, and that it needs to strengthen its capacity to respond (ROSHY-DROMET 2005, 2008). The climate change doctrine issued in 2009 by the President of the Russian Federation articulates the importance of considering climate change at all levels of decision-making and economic activities.

The Russian interest in the Central Asia energy sector runs in both directions - as a buyer of the region's fossil fuel resources and as a bulk seller and a retailer of refined petroleum products. Russia adds natural gas from Central Asia to its distribution network of pipelines, and assists the region with gas and oil exploration. But high dependency of Russia's economy and budget on energy exports in the light of significant fall of global oil and gas prices has led to major economic crises in 2015-2016, with a deterioration of the ruble exchange rate and job losses. These developments had different effects on the economies of the Central Asia countries, with those who rely most heavily on economic and working ties with Russia the most affected.

China has recently completed construction of two important pipelines to the Caspian region. One supplies oil from Kazakhstan, and the other supplies gas from Turkmenistan. The pipelines lead to western China where episodic

riots have occurred, and both the energy security and the economic boom associated with the new pipelines may improve stability in the area by opening an alternative energy supply and by creating jobs. Similarly, the new markets opened by the pipelines may help the Central Asia countries buffer the economic shocks common in the oil and gas industries, improving economic and social security and providing more stability. Diversity in markets generally plays a positive role in economic stability, as more sources and trade relationships provide alternatives when one market experiences a temporary shock or failure. Diversity in food sources, for example, offers protection against crop failures and increases food security. The overall slowdown of the Chinese economy has had an impact on trading and Chinese economic ties and business projects with Central Asia. After creation of the Eurasian Economic Union (EEU) in 2015, and Kazakhstan's and, later, Kyrgyzstan's entering the EEU Customs Union, trading and economic patterns with China and across the Central Asia region were starting to change.

China is increasingly present in the renewable and conventional energy market of Central Asia, and many small and medium scale hydropower stations, wind energy and solar power installations are being built with Chinese investment and technology. The region is also interested in Chinese investments in coal mining and in building coal-fired power plant capacity. There is an interest, particularly in Kyrgyzstan, in China's investments in coal-based cement production. Construction and repair of roads in Central Asia are mainly being done by China.

While not a direct geographic neighbour of Central Asia. the European Union (EU) is an important energy, transport and trade partner with wide policy influence and a strong commitment to responding to climate change. The findings of this EU-funded report will inform the policy direction for subsequent EU involvement in helping Central Asia respond to climate change and security risks, and may provide the basis for future development projects in the region. Recently, the EU decided to allocate 20 per cent of all development project funds to climate-relevant activities, and is interested in low-carbon development and projects to improve resilience. The European Union has played a decisive role in the adoption of the Paris Agreement, and is currently considering plans for climate change co-operation with Central Asia.

2.2 Climate change politics and mainstreaming

None of the Central Asia countries incorporates climate change into its national security strategy or considers it as a multiplier of threats to security.

In the fall of 2015, Kazakhstan, Kyrgyzstan, Tajikistan and Turkmenistan submitted their Intended Nationally Determined Contributions to the United Nations Framework Convention on Climate Change, and through this process elevated climate change discussions to the highest policy levels. culminating in speeches of the heads of states and governments at the COP21 in Paris. France in December 2015.

In the wake of the Paris Agreement, the countries need to specify further climate change actions. Since the estimated cumulative greenhouse gas emissions in 2025 and 2030, as defined by national contributions on a global scale, do not fit into the estimated emissions reduction needed to limit global warming less than 2°C, the countries will gradually revise their contributions, making them more substantial and effective. According to the main provisions of the Paris Agreement, the countries are to improve their systems of monitoring, reporting and verification on greenhouse gas emissions and climate resilience, to develop strategies for low emissions and adaptation, to foster adaptation measures and capacities and to facilitate co-operation at the regional level.

To prevent, mitigate and solve the issues of losses and damage related to adverse climate change impacts, including extreme weather conditions and slow onset events, UNFCCC has developed and adopted the Warsaw International Mechanism on Losses and Damage. This mechanism provides for co-operation on a range of matters - early warning systems, emergency preparedness, slow onset events, insurance tools - and on improving the resilience of communities, livelihoods and ecosystems.

At the regional level, the Climate Adaptation and Mitigation Program for the Aral Sea basin (CAMP4ASB), designed with support of the World Bank, funded by the international climate funds, and executed through the International Fund for Saving the Aral Sea (IFAS) with the Regional Environmental Centre, is expected to become the main regional climate co-operation and policy co-ordination platform in Central Asia, starting from 2016.

As Parties to the United Nations Framework Convention on Climate Change, all Central Asia countries regularly prepare and submit their National Communications, which contain the official information on climate change, pursuant to the requirements of the Convention. So far, all the countries of the region have finished and submitted their Second National Communications to the UNFCCC. Tajikistan and Turkmenistan have completed their Third National Communications, and at the end of 2013, Kazakhstan published its

- combined Third, Fourth, Fifth and Sixth National Communication to make it possible to synchronize its reporting with other UNFCCC Annex I countries. Before that, Kazakhstan's reporting and convention requirements were similar to those of other Central Asian states, but since receiving a special status in UNFCCC to the Kyoto Protocol the reporting requirements have changed.
- Kazakhstan has adopted an environmental code and a concept for a transition to a green economy in addition to pioneering emissions trading in the region. The country also provides subsidies for renewable energy and tax rebates for energy efficiency and special tariffs for renewables. Since changing its UNFCCC status, Kazakhstan has stood out among other Central Asia countries in relation to policy and climate-related activities and international attention.
- Kyrgyzstan's climate-related activities include a national strategy for sustainable development 2013-2017 and national strategies, programmes and laws for improving energy efficiency and renewable energy and climate adaptation. The country has established a high-level inter-agency Climate Change Co-ordination Commission on climate change, with a climate-related network of non-government organizations.
- Tajikistan has adopted a national climate change mitigation action plan and a national climate change and health strategy. In 2015, the country developed a national adaptation strategy and a national sustainable development strategy, approval and implementation of which are expected in 2016. Other climate-related national initiatives include national programmes on glaciers, energy efficiency, small-scale hydropower, disaster risk reduction and forests. Recently Tajikistan has developed, but not vet adopted, an environmental code. The current draft version does not consider climate-related issues.
- In Turkmenistan, the National Climate Change Strategy lays out the policy framework for building climate resilience and a low-emission economy. Turkmenistan has initiated policy documents and projects that aim to improve its agricultural and forest management practices, advance socioeconomic reforms and modernize industry and the energy sector.
- Uzbekistan is the region's leader in Clean Development Mechanism (CDM) projects, and foreign investments in emission reductions and solar energy development. The governmental authority for natural resources protection and the national hydrometeorological service are well versed on climate change issues, and collaborate on climate policy initiatives and projects, including with the Ministry of the Economy and other agencies in the development of a low-carbon development strategy. Major investments are planned to solar energy development and improving energy efficiency in the residential sector.

2.3. Governance

Most countries of Central Asia are members of intergovernmental organizations dealing with climate-relevant. environment and security issues, including OSCE, the Collective Security Treaty Organization (CSTO), the Hydrometeorological Council of the Commonwealth of Independent States, The World Meteorological Organization (WMO), the International Fund for Saving the Aral Sea and the Economic Co-operation Organization. These organizations provide co-operation opportunities on climate change and a broad range of security issues, and establish common governance principles. Each country has specific governance models and practices.

A country's planning and governance is a critical factor in its capacity to respond effectively to climate change. The Worldwide Governance Indicators (WGI) project compares the countries of the world against each other, and reports the rankings. The World Bank applies these indicators, among other factors, in the development of its adaptive capacity index – an attempt to quantify and summarize a country's potential to respond to climate change. The IPCC (2007) reports that, "The specific determinants of adaptive capacity at the national level...represent an area of contested knowledge," but says that, "Some studies relate adaptive capacity to levels of national development, including political stability, economic well-being, human and social capital and institutions."

The 2014 WGI rankings for Central Asia vary by selected indicators and by countries. Also, there may be significant differences in the same indicator for one country from year to year. Turkmenistan and Kazakhstan rank the highest in the region (48th percentile) in political stability, while the lowest stability is attributed to Kyrgyzstan and Tajikistan. Kyrgyzstan leads in voice and accountability (30th percentile). In all other indicators, Kazakhstan ranks highest in the region, including government effectiveness (54th percentile), rule of law (34th percentile) and control of corruption (26th percentile). The higher the ranking, the better the performance and quality.

The centralized decision-making and leading role of the governments and their leaders generally favoured by the Central Asia countries sometimes is a pillar for their stability and government. This approach, however, does not always take into account the local potential and capacities to conduct climate-related and environment activities. In the capital cities the central authorities and experts may have a better understanding than local officials of the countrywide picture and the threats associated with climate change, but the laws, strategies and plans they develop may overlook local specificities due to the size of the territories and the differences in physical and economic geography, among other reasons. Civil society players, especially environmental non-governmental organizations (NGOs) in Kazakhstan, Kyrgyzstan and Tajikistan are currently helping to bridge this gap in knowledge and skills at the local level, and are mobilizing resources to take local climate or environmental actions.

In Kyrgyzstan, the Central Asia country with the most decentralized government, Parliament plays an important role in governance, and the ministries routinely consult with public advisory councils to listen to the ideas and concerns of citizens and NGOs. In Kazakhstan, the introduction of egovernance and public services has provided the citizens with a greater access to climate information and decisionmaking, and has opened the opportunities for members of the public to express their opinions. In all Central Asia countries, the hydrometeorological services play the major role of forecasting and providing information on extreme weather and climate events.

2.4. Social dynamics

The examination of social dynamics in the region facilitates an understanding of the human capacity for dealing with climate change impacts, and for the insecurities and challenges these impacts may cause. Knowledge of education levels, the percentage of employed and unemployed, the distribution of wealth and income, and vulnerable groups based on age or gender can guide policy makers in identifying the scope of adaptation measures that may be necessary and that are feasible. Future projections compared to the current situation will also help estimate what contribution could be expected for adaptation.

Central Asia is home to more than 65 million people (UN DESA, 2012; national population estimates, 2015). Most are young and living along the main rivers or oases. The

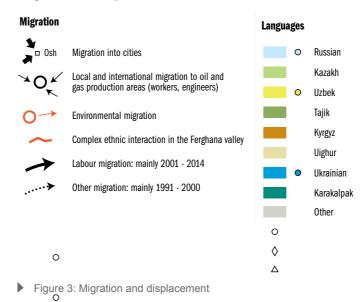
population has been growing at a rate of 1.3 per cent to 2.4 per cent per year, with Tajikistan exhibiting the highest growth rates. By 2050 the population in the region may approach 85 million (UN DESA, 2012).1

The Ferghana Valley has the highest rural population density in Central Asia ranging from 300 to 660 people per km². The piedmont areas in the south-eastern parts of Central Asia are also densely populated. Deserts in the interior of Central Asia and along the eastern Caspian are among the least populated. With the demise of the Aral Sea and the diminished capacity of the Caspian Sea to support fisheries, the coastal populations declined, but the booming oil and gas industry is reinvigorating communities in the Caspian area (ENVSEC, 2008, 2011).

The agricultural areas include fertile mountain valleys and mountain areas in Tajikistan and Kyrgyzstan, and lowland oases, river valleys and deltas in Kazakhstan, Uzbekistan and Turkmenistan, and vast steppes of northern Kazakhstan. Nomads work in the high mountains of Kyrgyzstan, the deserts of Turkmenistan and the deserts and steppes of



Migration and displacement



Kazakhstan pursuing a centuries-old lifestyle reshaped by modern conditions in the Soviet era and reflecting presentday realities. The Ferghana and Zarafshan Valleys are a mix of urban and rural population and lifestyles. Figure 3 depicts the migration patterns in the region in recent years by type of migration.

٠	German
•	Korean
A	Chinese
1	Minorities in the Pamirs: Yaghnobi, Bartangi, Shugni, Ishkashimi
	Sparsely populated areas
	International borders
	Disputed borders
0	200 km

Map produced by ZOÏ Environment Network, August 2010

¹ See also: http://www.census.gov/population/international/data/idb/informationGateway.php

2.4.1. Socioeconomic migration

In the 1990s, the ethnic migration saw the regular outflow of the population from the region. In the early 2000s, the economic boom in Russia and Kazakhstan was accompanied by huge labour migration from poorer countries of Central Asia and increase in inner urbanization. These types of migration are likely to continue in near future, and some portion of labour migrants can settle permanently and relocate their families.

Remittances from labour migrants account for a significant proportion of national incomes and external investments in the isolated mountain countries, especially in Kyrgyzstan and Tajikistan, and improve economic security in the short run (ILO. 2010). Taiikistan is often in the top ten countries relying on remittances from abroad - more than US \$3.0-3.5 billion per year in 2012 and 2014. In 2013, remittances amounted to 50 per cent of the country's gross domestic product (GDP), making Tajikistan the country most dependent on remittances in the world (World Development Indicators, 2015: World Bank, 2015). The share and overall amount of remittances in Kyrayzstan is lower, but still significant - almost 30 per cent of GDP.

As a result of economic stagnation, inflation and currency depreciation in Russia since August 2014, remittances from Russia to both Tajikistan and Kyrgyzstan have declined by as much as 40 per cent. Job opportunities declined, and a number of labour migrants could not find employment. Such reductions in remittances to both countries and the limited job opportunities may be reflected in the socioeconomic conditions in the home countries.

Statistics for 2016 have not been published yet, but overall monitoring, price indication and media coverage suggest worsening conditions. In 2015, reduction in labour migration amounted to 18-25 per cent (national reports and WB estimates) resulting in return of many unemployed migrants, labour market stress and, finally social pressure.

In theory, labour migration may reduce the reliance on natural resources in the home countries of the migrants, and may therefore make the countries less vulnerable to climate change, but the system is less than ideal. Reliance on remittances comes with the social instability associated with separated families – particularly the added pressure on women left behind – and the opportunities to work in another country depend on that country's economic and labour conditions and on its immigration policy (OSCE ODIHR, 2012). The loss of skilled workers is another cost of migration, and some areas have yet to replace the experts and managers - key contributors to successful reform - who left soon after the Soviet collapse.

Disruptions in labour migration accompanied by worsening climate conditions in areas that are dependent on migra-

tion and external sources of support - mainly Tajikistan and Kyrgyzstan - are likely to increase vulnerability. The current volatile situation in the Middle East shows how severe climate events can contribute to growing socioeconomic and political tensions that ultimately resulted in a massive exodus of refugees to neighbouring countries and Europe.

In Central Asia, immigration and foreign labour are associated with the development of trade, industry and energy sectors. As noted by the International Organization for Migration China's economic expansion and the recovery of relations with its ethnic minorities - the Kazakhs. Kvrovz. Tajiks and Uzbeks - were the cause of increasing immigration from China to Central Asia (IOM, 2015). Since 2011, Kazakhstan has issued more work permits for Chinese labourers than for any other group. In Kyrgyzstan and Tajikistan, Chinese immigrants have found work in trade and construction, respectively.

Several thousands of ethnic Kazakhs who had moved to China. Mongolia or elsewhere during the Soviet era of political repression, famine and agricultural collectivization at the beginning of the twentieth century are returning to Kazakhstan. Kazakh authorities refer to these returnees as "Oralman" and support them through social integration programmes, and by providing housing and financial assistance to start new businesses.

During famine, drought and instability, some Afghan people found shelter and refuge in the border areas of Central Asia, Pakistan and Iran, but many later returned to their home countries. The precarious current situation in Afghanistan, coupled with the impact of severe weather events and longterm climate change, may again force some ethnic groups associated with Central Asia (Tajiks, Uzbeks, Kyrgyz, Turkmen), residing in the border areas to emigrate to safer places.

2.4.2. Urbanization

Urbanization is seen as a way to make the access and use of resources more efficient by reducing transport and delivery costs. The trade-off is that urban residents are almost fully dependent on urban authorities for the delivery of public services such as drinking water supply, waste water disposal and energy supply, and can lack resilience when these services fail or degrade. The growth of urban areas in Central Asia can put significant pressure on these public services. Maintaining them in the face of increasing demand stresses governments while upgrading these services requires significant long-term capital investment that may be beyond the means of local governments.

The impact of seasonally harsh weather and long-term changes to climate can mean that a slow degradation or outright failure of urban services will place large numbers of people in disastrous conditions where quick-fix relief will be insufficient. An example would be a heatwave affecting a city with a contaminated water supply where overall supply already falls short of demand.

2.4.3. Environmental migration

Climate change is likely to affect different populations and areas in specific ways. The effects will vary by location, and according to the specific sensitivities of the affected communities. Similarly, the ability of communities to respond to climate change and to cope with the consequences will vary by each community's specific political, economic, environmental and social circumstances and where the ability of communities to respond is low may cause environmental migration. The migration policies in the future may significantly influence security, but the range of possibilities is wide: restricted migration would likely increase domestic economic and environmental pressures and instability, and more open migration would likely have the opposite effects.

In recent years. Central Asia has experienced several waves of migration and temporary displacement. Water and Bosch. 2012: Zarifi. 2011: CORE IFSH. 2012: BBC deficits and drought in the Aral Sea region in the 1990s News, 2013; Mamyrayimov, 2013). and again in 2000 and 2001 displaced many people (UN Environment and ICSD, 2006). The hardest hit area was 2.4.5. Education the Amu Darya River delta (ENVSEC, 2011). Most people eventually returned to their original homes, but many are A relatively well-educated Central Asia population is one posconsidering permanent migration (UNESCO, 2013). In the itive legacy of the Soviet era, and even today the literacy rate 1990s, former highland migrants to the lowlands (forcibly in the region is comparable to those in countries with develresettled by the Soviet authorities to support agricultural oped economies. But public expenditures for education are development projects) reversed course and returned to the lower since independence, and the education system has mountain areas they had left, and are now exposed to natdeteriorated. While the number of students and universities ural hazards that are not present in the lowlands (Univerhas grown in recent years, the quality of instruction, especialsity of Central Asia, 2012). The authorities consider most ly in the natural sciences and engineering, has declined (Uniaffected mountain dwellers to be "ecological migrants" and versity of Central Asia et al., 2012). In the mountain countries, assist them in construction of houses and starting up busithe awareness of climate change and other environmental nesses in safer locations. issues may be insufficient because of inadequate education.

Resilience to extreme weather and climate change at the An environmental migration from a semi-desert area in eastern Kazakhstan resulted from the radioactive contamhousehold level is related to income and education, and ination at the Semipalatinsk Test Site where the Soviets those households with sufficient incomes and educations exploded nuclear bombs over the course of four decades. are likely to be better prepared for any climate shocks. In This previously restricted area was declared an environaddition, income from diverse sources adds to economic mental disaster zone at the end of the Soviet era, and the resilience by protecting households from the loss of income population fled in fear of radiation. The site was closed from a single source (World Bank SDU SDN, 2011). Education and knowledge help communities and citizens find on 29 August 1991 by the decision of President N. Nazarbaev, and the clean-up and rehabilitation continues. The solutions and alternate sources of income, and a certain nuclear arsenal of Kazakhstan has been dismantled and, level of knowledge is essential to the implementation of apapart from environmental and safety considerations, this propriate technologies to respond to climate change. step was crucial in the global security and non-proliferation agenda. According to official estimates (President of Ka-2.4.6. Poverty and welfare zakhstan, 2009), the Semipalatinsk site affected 1.3 million people of several generations, a number that is probably Economic recession in the early years of independence afcomparable in scale to the Aral Sea crisis. ter the collapse of the Soviet Union led to levels of poverty

2.4.4. Religion

After independence the state authorities adopted a laissezfaire attitude toward religion, and Islam - the most practiced religion in the region - grew and expanded over time (Munster and Bosch, 2012; CORE IFSH, 2012). Islamic practices in Central Asia range from the traditional to the modern. Islamists were not the only religious group to express the desire to incorporate religious principles into governing, but after its civil war. Taijkistan became the first and only country in the region with an Islamic political party officially registered and active until 2015 (Munster and Bosch, 2012; CORE IFSH, 2012).

With Central Asia becoming open to the Islamic world, radical Islamists saw the opportunity to influence the region. The rise of radical movements has led to outbreaks of violence in some places (Munster and Bosch, 2012). Because of Afghanistan's proximity, extremists hiding there have been able to promote opposition, particularly in the years of civil unrest and limited control. The threat of fundamentalism remains among the common regional security concerns expressed by the Central Asian countries (Munster

in the mountain countries as high as 75-80 per cent (UNDP Kyrgyzstan, 2002; UNDP Tajikistan, 2012; UNECE, 2013). Donor support was critical at the peak of the poverty and humanitarian crisis, especially in the Tailk Pamirs, and poverty levels have declined dramatically. Poverty levels in Tajikistan, which remains the most impoverished country in the region, fell below 35 per cent by 2014 (World Bank, 2015).

Poverty rates in Tajikistan are highly seasonal (World Bank, 2015), and can vary significantly for several reasons. In rural areas, agricultural vields determine household income to a large extent. During harvest, there is more work and income for those who produce and sell agricultural products. Work and income outside the agricultural sector also vary seasonally; for example, remittances significantly increase in summer and autumn.

The Kyrgyz poverty level varied with the economic crisis and political disturbances – from 32 per cent in 2009 up to 38 per cent in 2012 (UNECE, 2013), and down to 30 per

2.5. The economic situation

The countries economic conditions are among the most important determinants of their financial capacities to address climate challenges, to adapt their affected sectors to new circumstances, and to maintain a path to a green economy via economic modernization, and thus to reduce their contributions to global climate disruption.

Shocks and overall economic decline characterized the first decade of independence in Central Asia. The following decade, when the countries of the region were beginning to find ways to move forward, coincided with a global economic boom. The countries rich in fossil fuels benefited from growing demand and expanding manufacturing, while the other countries pursued new opportunities for labour migration and trade and services.

Central Asia's abundant natural resources are the foundation for the region's most important economic sectors. Rivers provide for hydropower development in the mountains, and for irrigated agriculture in the lowlands. Rich oil and gas reserves fuel the economies in lowland countries, and the mining sector is developing the vast mineral deposits that occur throughout the region. The exploitation of these natural resources without regard for environmental consequences has led to degradation, conflict and ecological catastrophes. The continuing reliance on these resources for economic and social stability is gradually shifting to an environmentally responsible approach, but the added pressures of climate change and a growing population complicate the situation.

cent by 2014 (National statistics, 2015). In some areas, such as Batken and Dzhalal-Abad provinces, the poverty level is 45-50 per cent. Trade has come to a standstill at the largest country's market. Dordoi, which provided thousands of jobs, as a result of a number of factors in 2015 and 2016: joining the EEU, the deep economic crisis in Russia and Kazakhstan, the fall in global commodity prices and the growth of customs duties on goods from China, among others. Garment exports have fallen by 40 per cent hitting hard the most important source of jobs for women (National Statistics, 2015).

Poverty levels in Kazakhstan and Turkmenistan are below 5 per cent (UNECE, 2013).² Unemployment remains a problem, and many farmers and pastoralists migrate to find work abroad or in large cities. In Uzbekistan, 15 years ago poverty levels were at 27 per cent, but according to 2010 UNDP estimates, the rate fell below 20 per cent. Some people in Uzbekistan resort to labour migration to supplement their family incomes.

The worst example of economic development, which has led to the environmental crisis and the impact on regional climate, is the disappearance of the Aral Sea as the result of withdrawals of large amounts of water for irrigation. A different approach and resource-saving technologies could have avoided this catastrophe.

During the economic decline in Central Asia during the 1990s - as has occurred elsewhere in recessions - greenhouse gas emissions declined. As the economies have recovered, growth has favoured less heavy industrial development. Emissions in low-carbon economies, such as in Kyrgyzstan and Tajikistan, have remained generally low and stable.³ In Uzbekistan in the years since independence the gross greenhouse gas emissions remained almost unchanged with the economy and the population growing.⁴ In Turkmenistan greenhouse gas emissions have increased due to growth in gas production and exports.⁵ Most countries of the region have capitalized on the unintentional reductions to become good performers with respect to emissions in relation to output and population, but Turkmenistan and Kazakhstan greenhouse gas emissions per capita exceed the average global figure (World Development Indicators, 2015).

While the countries want to diversify and reduce their reliance on fossil fuels, the presence of subsidies and the absence of incentives inhibit progress, and the current economic realities do not favour a substantial reduction of climate change impacts. Those countries that intend to

The basic issue is not changes in fossil fuel prices per se. develop green economies and low-carbon industries face some challenges, the global recession among them. but the lack of predictability of the changes and the knockon effects. In the current context, Central Asia is suffering The regional leaders in renewables, apart from hydropowfrom lower fossil fuel prices, economic challenges in Ruser, are Kazakhstan, with a focus on wind energy, and Uzsia, disruptions in remittances and changing trade patterns. bekistan, with a focus on solar energy. The Central Asia countries are dependent on external markets and vulnerable to market stresses, and have yet Countries and communities have demonstrated that they to develop natural resource management strategies that account for economic developments, including consumer shifts to more sustainable energy sources and long-term projections of low oil and gas prices.

can adapt to natural gas deficits and irregular supplies by resorting to coal or bottled gas and other traditional local fuels - dung brick fuel and fuelwood - but such conversions may entail complicated changes to technology and systems, especially in industries, and have an impact on the environment, health and climate.

The mining sector in the region is relatively small in terms of workforce size, but generates significant tax revenues. The fact that the central governments take most of these Recent changes in global demand for and availability tax revenues could be a source of tension with the locals. A of fossil fuels, especially oil, affect the fossil fuel exportseries of changes in the operators of the mines, and local ers and importers in Central Asia. The 2014-2015 drop perceptions of broken promises, dubious hiring practices, in global fossil fuel prices reduced the income for several compensation inequities and environmental damage have Central Asia states, especially Kazakhstan, and may reall hardened resistance to mining ventures, especially in duce the ability of these governments to deliver social and Kyrgyzstan (Bogdetsky et al., 2012). The melting of glaeconomic benefits. But the knock-on effects for neighbourciers and permafrost in the mountains is complicating the ing countries of Central Asia that do not depend on oil and infrastructure and waste management requirements of gas exports, such as Tajikistan and Kyrgyzstan, are also mining operations located there (Torgoev, 2013; Aleshin significant. Lower global prices for gas and oil have not led and Torgoev, 2015). For Kyrgyzstan, and in the long term to increased growth in countries with net fossil fuel imports for Taiikistan, the mining industry and ferrous metals are due to other factors such as declines in the value of the as important as the oil and gas sector in Kazakhstan and Russian rouble and in remittances, the increase in con-Turkmenistan, and their development will largely determine sumer prices and a decline in auto imports, among others. both the economic prosperity and environmental balance.

2.6. The availability and condition of natural resources

Natural resources such as land, water and biodiversity are water use practices and overuse of pesticides and mineral essential for livelihoods. Their equitable and sustainable fertilizers – legacies of the Soviet era – continue to cause use is a precondition for the peaceful coexistence of comproblems today. A high proportion of irrigation water is still munities and for national security. Scarcity, degradation or being wasted: some drainage water flows into the desert over-exploitation of natural resources can, however, lead and evaporates, and some returns to the rivers carrying to tension or impede important economic activities such significantly higher than natural salinity. The irrigation sysas agriculture. Climate-induced degradation of natural retem thus takes fresh mountain water and renders it unfit for sources in combination with unsustainable management use without filtering. may increase the overall risks to security and stability.

Most wildlife management and conservation areas are the Central Asia boasts diverse physical, geographic and ecoresponsibility of the states, but there are some private huntnomic conditions. The northern part is mostly grasslands ing areas. Many protected areas have low economic value, and steppes that have been partly converted to croplands but their sheer size and the importance of the ecosystem in the middle of the twentieth century. Now they serve as services they provide make the condition of these areas an the breadbasket of Kazakhstan and the region as a whole, important consideration in the context of climate change including Afghanistan. The southern part of the region is mitigation and adaptation. In some instances, the use of the hottest and driest, and here crop production relies on the land or water for biodiversity conservation may conflict irrigation water. Smaller pockets of rain-fed agriculture apwith other prospective uses, especially mining and energy pear in and near the mountains. production. The increase in size and diversity of protected areas across the region is a positive trend and contributes Water is the region's most precious resource, and Central to ecosystem resilience in the face of climate change. Asia has long depended on irrigated agriculture and soil Figure 4 provides the details.

moisture for much of its food and fibre production. Wasteful

² See also: http://mdgs.un.org/unsd/mdg/Data.aspx

³ Second and Third National Communications of Tajikistan and Kyrgyzstan

⁴ Second National Communication of Uzbekistan and Third Communication draft

⁵ Third National Communication of Turkmenistan



Figure 4: Protected areas and migratory species

The percentage of forest cover in Central Asia is relatively low – from 3 per cent in Tajikistan to 9 per cent in Turkmenistan – and the lowland forests tend to be sparse while the mountain forests are denser. Most natural forests and plantations remain state owned. Individuals and associations manage a growing number of state-owned fruit and nut forests and plantations through long-term leases from the state. This practice of communal and private forest management has resulted in a boom in fruit and timber plantations, reduced deforestation and increased reforestation, all of which provide the benefits of carbon sequestration. On the other hand, the fragmentation of these areas can

occur if leaseholders either fence their areas or cut artificial barriers to secure their holdings, and the conversion of forest lands to other uses remains a possibility.

The importance of mountain regions in the maintenance of natural and agricultural biodiversity is difficult to overstate. The distribution of species by elevation results in a wide range of species and the ecosystems that support them spread across a relatively small surface area. The mountains of Central Asia harbour genetic resources of the wild species of several domesticated plants and animals - wheat, apples, almonds, walnuts and pistachios, and horses, goats and yaks. Still, climate change may alter the tion and exportation from Central Asia, attention is needed agricultural biodiversity of the region. to the environmental costs of extraction and to the equity of the distribution of the benefits.

Scarcity and degradation of resources is a common theme

in studies of interactions of climate change and security. Security-related tensions are likely to increase where in-This report focuses on mountains and water ecosystems creased extraction and exploitation leads to increased as the most precious resources that evoke the biggest conharm to the environment, and increased income is concern in Central Asia with respect to environmental security centrated and does not benefit all stakeholders. Disagreeand future development. ments and tensions related to land, water and pastures appear in reports or news more frequently than any other Central Asia as a whole appears on the surface to be well type of natural resource dispute. Other environmental toppositioned to benefit from global demand for a range of reics repeatedly covered in the news include the extraction of sources, particularly in terms of fossil fuels, water-based mineral and energy resources, safe waste storage and enenergy generation, base commodities such as gold and ergy supplies and related deforestation. In some situations, uranium, and genetic resources to cite a few. However, if the stress by adverse weather and climate factors serves to exacerbate these conditions. demand-driven global scarcities increase resource extrac-

2.7. Agriculture and food security

During the Soviet era, land was the property of the state, ownership. In the other countries, market reforms have led and agricultural production was the work of large collective to a range of responsibilities for land use and management. farms. The Soviets particularly favoured cotton production All across the region, efforts are underway to improve agri-- which uses large amounts of water - and built huge ircultural techniques for more efficient and sustainable use of rigated infrastructure and set aside vast tracts of lands. A land and water resources. Land-use practices for rain-fed fraction of lands was granted to rural and urban dwellers crops in northern Kazakhstan have improved (Karabayev, for use as kitchen gardens for their own benefit. Since in-2012) and Integrated Water Resource Management has dependence, Uzbekistan has continued a similar approach been initiated in several areas in the Ferghana and Zarafpursuing crop diversification and agricultural reforms, shan Valleys (Dukhovny and Stulina, 2008; Dukhovny, though the state still plays a key role in farming and land 2008) (See Figure 5.).



Figure 5: Agriculture, fisheries and land use

The large collective farms were reconfigured into smaller units with more individual farmers responsible for their own production. With growing self-determination, farmers have increasingly more say in what and how much to grow, and have to strike a balance between growing crops for cash or for food for their families (University of Central Asia et al., 2012), but lingering legacies of the Soviet system and the nature of land ownership mean that farmers are often still influenced by state policy, in particular when it comes to the production of cotton and wheat. Across the region 50 per cent of the population relies on their own agricultural production for food and income. The selection of crops is a function of the food-or-cash balance, elevation, terrain and climate. One result of the new regime is a narrower range of crops in rotation (University of Central Asia, 2013). In Tajikistan the increase in rain-fed lands designated for food production and the deforestation related to energy shortages have led to an increase in soil erosion in many mountain areas (PALM, 2011; University of Central Asia, 2013). Salinization of irrigated lands poses another major problem for crop productivity and affects the quality of irrigation run-off discharged into the rivers (ICARDA, 2007; ENVSEC, 2011). In general, crop production in Central Asia has improved and The livelihoods of many nomads depend on pastures both diversified since independence, but agrometeorology servicin the flatlands and in the mountains. The projections rees have declined and no longer provide sufficient support for lated to pastures come with large uncertainties in view of farmers and pastoralists. Previously, farmers and pastoralists climate change, but in general, summer pastures may berelied on agrometeorological and water advice and forecasts come less productive.6 Winter pastures, however, are alin their planning and management - for the timing of planting ready under greater stress, and may experience additional and the preparation for extreme weather, locust infestations negative effects from climate change.7 and livestock grazing pattern, for example. The decentralization of agricultural production complicates the situation be-Many productive agricultural areas in the region are sensitive to the risk of desertification. Droughts, heatwaves and cause now more individuals need the information. The uncertainties associated with climate change, in combination disrupted precipitation patterns all potentially contribute to with the lack of agrometeorological and hydrological support, increasing aridity, and all are likely in a changing climate. Increasing temperatures, higher rates of evapotranspiracompromise the food and water security of these countries.

The region has achieved a substantial decrease in per capita and per hectare water use, and ongoing water sector rethe risk of soil dryness and may reduce crop productivity forms and better technologies promise even more improveby 30-50 per cent.⁸ Such losses in productivity may affect ments (Dukhovny, 2010). But the efficiency of water use in bread prices and undermine food security both in Kazakhagriculture is lagging behind modern standards and is not stan and in other countries in the region. sufficient to easily overcome climate change impacts, such as occasional severe droughts, and in the long term, water Regardless of land ownership in the region, governmental scarcity. In terms of water sources, the water scarcity index and institutional support for sustainable land management for 1980-2014 has increased for most countries of the Aral is insufficient to the task. Farmers lack reliable access to Sea basin from low and moderate to high, except for mounwater for irrigation and guality seeds, and common grazing tain areas rich in water. In the central part of the region, local lands are overused and depleted. This general absence of capacity for land stewardship adds to the region's vulnerand transboundary water sources are guite adequate, but ability to climate change. Some areas may benefit from an the northern and southern regions of Central Asia and the Amu Darya delta experienced water scarcity, and the index increase in precipitation, but flood and drought extremes has ranged from low to high (Shiklomanov, 2015). are also likely.

Pastures remain in community or local government ownership, and serve nomadic pastoralists. Immediately after the end of the Soviet era, livestock numbers declined dramatically. High-mountain natural pastures were relieved from overgrazing, while those nearby settlements and in lowlands suffered extra pressure (PALM, 2011; University of Central Asia, 2012). Among the Central Asia states, Tajikistan is the most food insecure, and while the situation has improved over the past 10 years compared to the preceding decade, the Tajik diet is still inadequate in terms of calories consumed and diversity of foods consumed. Children, women and the poor are particularly affected.

2.8. Energy production and security

Both fossil fuel and hydropower energy producers face presthe International Coal and Climate Summit, UNFCCC Exsures related to climate change. The global climate change ecutive Secretary Christiana Figueres highlighted a number politics focus on reducing fossil fuel emissions, but efforts of issues related to the use of coal as a fuel, suggested that to reduce emissions may have economic consequences for any strategy to curb greenhouse gas emissions may have energy producers. Hydropower offers the potential of meeteconomic, environmental and social implications for the coal ing the challenge of fulfilling the energy needs at the counindustry, and called on industry leaders to transform and ditry and regional levels, but climate change may reduce that versify beyond coal (UN Environment News, 2013). Figure 6 potential by disrupting water regimes. shows the energy sources by type across the region.

The future of coal is a potentially complicated issue in the region, which is discussed globally. In a keynote address at

Many productive agricultural areas in the region are sensitive to the risk of desertification. Droughts, heatwaves and disrupted precipitation patterns all potentially contribute to increasing aridity, and all are likely in a changing climate. Increasing temperatures, higher rates of evapotranspiration and changes in precipitation patterns in northern areas of Central Asia, mainly in northern Kazakhstan, increase the risk of soil dryness and may reduce crop productivity by 30-50 per cent.⁸ Such losses in productivity may affect bread prices and undermine food security both in Kazakhstan and in other countries in the region.

⁶ Second National Communication of Kazakhstan

⁷ Second National Communication of Kyrgyzstan

⁸ Second National Communication of Kazakhstan





Fossil fuel as primary energy source

UZOEKISTAN Oil and gas

CKAZAKHSTAN Coal

 \cap

Δ

×

0

TAJIKISTAN

Hydropower as primary energy source

Coal	•	Hydroelectric power plant
Oil or gas pipeline	0	Hydroelectric power plant under construction or projected
Projected oil or gas pipeline	\sim	River
Oil or gas field		Central Asian mountains: considerable unused hydropower potential
Coal mining		Nuclear power plant
Thermal power plant (coal, oil, gas)		Projected nuclear power plant
		International borders
		Disputed borders
	0	200 km
		ZQĨ Environment Network, August 2016. on of experts' opinion and analysis

▶^OFigure 6: Energy Sources

In Kazakhstan, coal is economically important and is a duction has not kept pace with growth in demand, and the common, affordable fuel for households. Neighbouring countries are no longer self-reliant for power. Their reliance countries, such as Kyrgyzstan, are dependent on Kazakh on hydropower as their main energy source demonstrates the vulnerability of dependence on a single renewable encoal imports. On the other hand, modern and cleaner coal technologies and more efficient coal-fired plants and boilergy source that cannot provide smooth, consistent proers can reduce carbon emissions. Important improvements duction. A mix of energy sources offers insurance against have already reduced gas flaring in Kazakhstan through episodic interruptions - such as the freezing of rivers in adoption of the new legislation and introduction of technolextreme cold or low water levels - and may compensate for ogies for waste recycling. inadequate capacity. The two countries plan to significantly increase the production of coal and develop coal-fired thermal power plants. Uzbekistan also plans to expand the use of coal for growing energy needs of population and economy, but simultaneously is developing solar energy.

In south-eastern Kazakhstan, growing urban and industrial agglomerations around the city of Almaty and in the Lake Balkhash vicinity are experiencing increasing demand for imported electricity. To tackle energy security concerns in the region, the authorities are actively developing alternative energy sources, particularly wind and solar, and are looking into the construction of a nuclear power plant on Lake Balkhash or the Irtysh River, or the construction of a

Climate change is likely to become an increasing factor in the countries' energy planning. Long-term projections for water resources are highly uncertain, and extreme weather events, particularly cold and heatwaves and droughts, are large thermal power station. increasingly likely to disrupt production conditions. Extreme rainfall and rapid snow and glacier melt events may cre-Tajikistan and Kyrgyzstan - the least energy secure counate engineering problems associated with the protection of tries in the region - import natural and condensed gas and crucial infrastructure. All of these potential outcomes have liquid fuels. Families and businesses often resort to local downstream implications, and the downstream countries coal and wood, which are also in short supply. Power promay push for water management that suits their own needs.

2.9. Water-agriculture-energy nexus

Agricultural land is a key resource throughout Central Asia. processes and the secondary effects of significant climate Water is also critical, not just for normal human consumpevents - such as persistent droughts, fires or floods - even tion and the sustenance of the natural environment, but also more critical. Impacts include crop losses and food shortfor agricultural and industrial production. Likewise, energy ages and energy shortages with consequences for entire resources are necessary to fuel both economic developcountries and particular regions. The interdependencies bement and support a comfortable standard of living. This tween the respective areas are described in below figure. nexus among water, agriculture and energy makes climatic

Water-agriculture-energy nexus

- Water for Food: Irrigation, livestock, food processing
- · Water for Energy: Heating, cooling thermal power plants, hydropower, irrigation of bioenergy crops, extraction and refining
- Energy for Water: Extraction and transportation, water treatment, desalinization, wastewater, drainage, treatment and disposal
- · Energy for Food: Crop and livestock production, processing and transport, food consumption, energy for irrigated crops
- · Food for Energy: Competition between bioenergy and food and fibre, production for water and land
- · Food for Water: Impact on water supply, impact of run-off

As the five newly independent countries replaced the unia source of disputes and economic hardships. The abunfied Soviet view and economic planning system, opinions dance and uneven distribution of benefits from fossil fuel resources had the same effect (ENVSEC, 2008, 2011). on the appropriate balance in the use of water resources diverged sharply. In the case of hydropower development and the associated water use, perceived and actual ineq-The tension between the highlands and the lowlands over the uities in the distribution of benefits and impacts became use of water for energy production and irrigated agriculture

- Climate Change and Security in Central Asia Regional Assessment Report
- \bigcirc

34

is a crucial issue in the region. The effects of climate change are likely to reverberate throughout the water-agricultureenergy nexus, and make a difficult situation worse.

The water resources in the Aral Sea basin are used to such an extent that any significant stress resulting from weather extremes and climate change affects all users, especially those downstream. The water infrastructure in Central Asia was designed in the Soviet era for the region to serve regional tasks and projects, but since independence each country owns and maintains its infrastructure with the exception of some cross-border canals, key reservoirs and pumping stations still held in common or operated jointly (ENVSEC, 2011).

The downstream states prefer to maintain the old status quo in regional water management, counting on the historical hydrology baseline, water allocations and arrangements. The upstream states opt for revision of the water management schemes in line with new political and economic realities (ENVSEC, 2011). In line with the growth and development of the national economies in the region. the countries are pursuing national and sector-level water reforms in the national interest. At the regional level, however, water reform discussions are in stalemate. The increasing demand for cheap hydropower is creating an opportunity for countries with abundant hydro sources to sell power to both close and distant neighbours, but current plans for significant growth in the capacity to produce hydropower and regulate water flow may intensify the upstream- downstream tensions.

When water resources are low, the mountain countries gain leverage with the more economically powerful and energy secure lowland countries, and can bargain for energy supply in exchange for the increased release of water that would ensure water security for agriculture and communities downstream. When water is abundant, however, the mountain countries cannot retain and regulate it all, and the lowland countries receive all the water they need for irrigation or even more without having to make concessions or maintain energy co-operation with the highlands.

In the past 20 years a lack of co-ordination or willingness to coordinate over water releases balancing hydropower against irrigated agriculture demands resulted in downstream flooding episodes in winter and deficits in summer. Upstream countries suffer from energy deficits or economic losses due to the limitations of energy exchange. As a result, plans for further hydropower developments in the upstream countries are viewed with suspicion by the downstream states, although mutually beneficial solutions exist. When the countries discontinued their energy exchange system, new markets formed, but the connections and markets are poorly developed. Trading fossil fuels for electric power or for the provision of water services is still a possibility. Whether the countries continue to pursue their own narrow national interests or take a collaborative approach at the regional level may determine whether the tensions escalate or diminish (ENVSEC, 2011). Climate change, as other challenges, can either contribute additional stress or provide the countries the impetus to cooperate for the common good.

2.10. Critical infrastructure

According to the IPCC (2014), "Critical national infrastructure is defined as assets (physical or electronic) that are vital to the continued delivery and integrity of essential services on which a country relies, the loss or compromise of which would lead to severe economic or social consequences or to loss of life."

These types of infrastructure in Central Asia are both critical and sensitive to climate change and extreme weather conditions:

- High-elevation mining facilities located in permafrost with active or historical tailings
- · Hydropower stations and power transmission lines

- · Small dams and irrigation systems vulnerable to damage
- Oil and gas pipelines and facilities, especially on the Caspian Sea
- High-elevation strategic roads and other major traffic routes
- Municipal sewage and water supply systems and other vital services

Subsequent sections of this report provide the details and rationales on each of these sensitive and critical types of infrastructure and threats associated with climate change impacts and extreme weather conditions. Climate trends and projections are available at the global, regional, national and sometimes local levels and usually consider the following:

- · Average annual and seasonal temperature
- Number of hot days and nights and frequency of heatwaves
- Average annual and seasonal precipitation
- Number of days above and below precipitation thresholds
- Number (frequency) of extreme weather events

Among the reliable sources of climate information are the following:

 International Panel on Climate Change publications, including special reports and the Fifth Assessment Report, and international online resources with climate data and climate change models

3.1. Trends

The IPCC Fifth Assessment Report (AR5) finds that each of the last three decades were successively warmer than any previous decade since 1850, and that multiple independent datasets show warming in the range of 0.6° C to 1.0° C over the period of 1880-2012. The level of carbon dioxide in the planetary atmosphere is higher than at any time in the past 800 000 years.

In 2015, average level of carbon dioxide exceeded 400 parts per million – a symbolic threshold of continuing man-made impacts on the global atmosphere. According to WMO and National Aeronautics and Space Administration (NASA) estimates, 2015 became the hottest year over the entire period of meteorological observations, in part as a result of El Niño. The IPCC report notes that ice sheet losses were substantial, glaciers have diminished and the sea level has risen.

In consideration of the differences in the periods covered and the analytical approaches to climate change trend

- WMO and regional climate centre publications
- National communications to the United Nations Framework Convention on Climate Change
- Country statements, positions and presentations at international conferences
- National policies, programmes and plans related to environmental issues, natural resources and adaptation to climate change
- · Peer-reviewed international research

An understanding of the climate trends and projections for a country and a region provides the basis for the analysis of climate change risks and hazards under this study. Such analyses, however, may be limited by weaknesses in the data and uncertainty in the projections.

analysis between Central Asian countries and international researchers (Unger-Shayesteh et al., 2013), this report relies on the North Eurasia Climate Centre (NEACC) established by the hydrometeorological services of the Commonwealth of Independent States (CIS) to conduct climate monitoring and periodic reporting (NEACC, 2015).

According to the consolidated annual report on climate change in the territories of the CIS member states for 2014, since the mid-1970s both global and regional temperatures have increased (NEACC, 2015). The linear trend of annual average global temperatures for 1976-2014 shows an increase of 0.17° C/10 years, and for the CIS countries an increase of 0.41° C/10 years, which is almost two and a half times higher than the increase in global temperatures. In Central Asia, the most rapid growth of the average annual temperature occurs near the Caspian Sea and inland areas (Figure 7).



Annual average temperature change 1976 - 2012 (trend of change in °C/10 years)

0.2 0.4 0.6 +0.8 °C

Map produced by Zoï Environment Network, August 2016. Source: Interstate Council on the hydrometeomology of the CIS

Figure 7: Annual average temperature change, 1976-2012

The Aral Sea region and the southern desert regions of Central Asia – in the south of Kazakhstan, Uzbekistan and

Turkmenistan has experienced a decline in rainfall of over 5 per cent per decade (Figure 8).



Annual average precipitation change 1976 - 2012 (trend of change in % per 10 years)



Map produced by Zoï Environment Network, August 2016. Source: Interstate Council on the hydrometeorology of the CIS

Figure 8: Annual average precipitation change, 1976-2012

The most intensive temperature increase for the region happens in the spring, especially in the inland areas of Central Asia between the Aral Sea and Lake Balkhash. Summer temperatures have significantly increased in the Caspian region, as well as across Turkmenistan and Uzbekistan. Summer warming in the eastern parts of Kazakhstan, Tajikistan and Kyrgyzstan is weak. An autumn warming trend was observed throughout Central Asia, particularly in the Caspian and the northern areas of the region. The southern parts of Central Asia, such as Turkmenistan and the Aral Sea region, have seen a decrease in precipitation. Some increase in precipitation has occurred in the mountains. A winter reduction in precipitation was registered in Turkmenistan, and in some areas of northern Kazakhstan. In contrast, precipitation in high mountain regions of Central Asia is growing. In spring rainfall declined in the southern desert regions Snowpack plays a critical role in the water cycle in Cenof Central Asia, while increasing in the northern steppe tral Asia. For the last 30 years, according to MODIS space monitoring, higher temperatures have shifted the melting of regions. Summer precipitation declined in some areas, but increased in others, especially in the mountains. Most of the the mountain snowpack to earlier dates. Since snow melt central and northern Kazakhstan experienced a decline in and rainfall are the two main sources of water run-off from autumn precipitation at a rate of over 5 per cent per decade. the mountains of Central Asia, climate change effects will In this region higher surface temperatures combined with largely determine the availability of water. The melting and lower rainfall has led to an increase in evaporation and a retreating of glaciers may have an even more significant reduction in soil moisture, increasing the risk of droughts effect on rivers largely fed by glaciers. and reducing vegetation potential (Shiklomanov, 2015).

3.2. Scenarios

Since the release of the initial National Communications stan (Mannig et al., 2013). Summer and autumn conditions on climate change by the states of Central Asia roughly 15 will likely become drier for most of Central Asia, while the years ago, much progress has been achieved in climate largest increases in summer temperatures are expected science and remote sensing, global climate models and the in the southern areas (Mannig et al., 2013). In mountain downscaling of these models to capture local specifics and and piedmont areas of Uzbekistan, increases in winter preto improve understanding of the effects on glaciers, run-off cipitation and reductions in summer rainfall are expected, and ecosystems. On the negative side, those years have while the annual amount is not likely to change. seen limited progress in global climate negotiations and greenhouse gas mitigation. The breakthrough came only in Confidence is growing in projections that climate change will reduce precipitation in the entire Mediterranean region up to Iran and including southern areas of Central Asia (IPCC, 2013). The Tien Shan and Pamir mountains, however, could be an exception for which global climate modmountains whereas regional climate models show a trend

2015 with the Paris Agreement supported by countries submitting their Intended Nationally Determined Contributions (INDCs) to reduce greenhouse gas emissions and adaptation. The Paris Agreement has inspired countries to unify their efforts to limit global warming to less than 2°C and els show an overall decrease in precipitation over these significantly reduce emissions by the end of the century. towards wetter conditions. The second national communi-Nonetheless, the latest generation of climate change scecations had not considered this possibility, and the effects narios for Central Asia (IPCC, 2013; Mannig et al., 2013) on large rivers may be less dramatic than the previous suggest a 1°C to 3°C increase in temperature by the 2050s. communications and assessments suggested. On the other hand, significant climate warming in the mountains and But if greenhouse gas emissions are not reduced soon, temperatures could exceed today's by 4°C to 6°C by the higher rates of evaporation may offset an increase in preend of the century. The largest increase in temperature and cipitation and result in the reduction of run-off, especially precipitation is expected in winter in the northern parts of since the regulating role of glaciers will decline greatly. Central Asia and in the mountains of Tajikistan and Afghani-

3.3. Extreme events: Dynamics and projections

A recent IPCC report on extreme events and climate change (IPCC, 2012) as well as national communications of the Central Asia countries to the UNFCCC call attention to the prospect of more damaging extreme weather events in the future. Drought is an extreme event that comes with the potential for increased water insecurity and serious economic and human consequences.

in the future. Drought is an extreme event that comes with the potential for increased water insecurity and serious economic and human consequences. Low-water years are particularly challenging due to population growth and increases in water needs, on the one hand, and strained inter-State relations over water, on the other (ENVSEC, 2011). The severe drought of 2000-2001 in the southern parts of Central Asia is a forerunner of severe weather events to come. The expert panel for 2016 El Niño provoked droughts in India and other parts of South Asia. In 2015, in Mongolia, the echo of El Niño gave rise to a dangerous phenomenon known as "dzud", in which livestock is not able to find food under the snow in winter, and a large number of animals die of hunger and cold.

Mountain glaciers, being in part reservoirs to regulate runoff, are melting and not capable of providing water supply in low-water years. In dry years, lowlands are the hardest hit by drought effects and get less water at a time when they need it most.

In the mountains, the increase in the number of days with heavy rainfall and rapid melting of snow due to high temperatures results in more frequent destructive mudflows.

The number of days with temperatures above 40°C has increased in the densely populated southern regions of Central Asia.⁹ This change affects agriculture and the health of rural and urban populations suffering from the heat, but the

authorities do not routinely issue extreme heat warnings, and have not introduced special regulations for working in such conditions. $^{10}\,$

In some mountain areas and valleys of Tajikistan the number of instances of hail is decreasing due to changes in weather patterns, including fewer cold waves, while in Uzbekistan, the duration of precipitation in the form of hail has increased. The Surkhandarya and Kashkadarya regions are most susceptible to hail events, and thunderstorms, especially in the Ferghana Valley and at the foothills, are covering a wider area.

In Turkmenistan, especially in the Caspian region, the winds have become less strong.¹¹

Many of the forested areas of Central Asia, including the saxaul desert forests, are less susceptible to wildfires, but the growth of the number of fire hazard days and conditions and inadequate forestry contribute to the increase in forest fires.

3.4. Slow onset events: Dynamics and projections

By their nature, slow onset climate events are less obvious, but climate change projections suggest that these events may have a greater overall effect than extreme events when social and economic systems lack resilience. The subtle long-term effects of rising temperatures and disrupted precipitation patterns will play out across the region with effects on different areas – glaciers, pastures, irrigated and rain-fed agriculture and large water reservoirs.

Mountain dwellers and hikers already report visible changes in glaciers, and measurements show that glaciers are thinning and retreating. Many low-elevation and small glaciers have disappeared. The rate of loss of glaciated area in the region is about 0.5 per cent per year (Savoskul and Smakhtin, 2013), with local variations depending on size, location and elevation. Over the past 50-60 years glaciers have shrunk by 5 per cent in interior high-altitude heavily glaciated areas of the Tien Shan and Pamir and by 15-20 per cent in lower altitude and smaller glaciated areas. In some regions, such as the south-western Pamir (Tajikistan) and the Dzungarian Alatau and Zailisky Alatau Mountains (Kazakhstan), glaciers have diminished by as much as 30-40 per cent (Vilesov and Seversky, 2013). Large glaciers declined minimally in area, but lost significant ice volume. Many glaciers have thinned and their ice bodies are now spotted with lakes and debris. The Fedchenko Glacier, the world largest mountain glacier outside the polar regions, has retreated by more than 1 km, and its surface dropped by 40-90 metres (Lambrecht et al., 2012).¹²

The 2014 World Bank report, "Turn down the heat", suggests that about 50 per cent of the world's glaciers will be lost at global warming of 2°C, and up to 70 per cent of glaciers at global warming of 4°C, but the large glaciers will continue for a long time.

Water flow in rivers fed by glaciers and by melting snow in the mountains shows an upward trend in recent years. Some rivers do not have significant changes in annual runoff, but have experienced some seasonal changes.

⁹ Second and Third National Communications of Tajikistan, Turkmenistan and Uzbekistan

¹⁰ Third National Communication of Tajikistan

¹¹ Third National Communication of Turkmenistan

¹² See also: Second National Communication of Tajikistan

The range of climate-related hazards is broad and includes events that are both rapid onset and that have a slow cumulative development over time. Floods, extreme weather, avalanches and wildfires are generally rapid onset hazards. Drought, sea level rise and fluctuation, land degradation, changes in pest and disease patterns and crop suitability are hazards that unfold over periods ranging from months to years. Central Asia also experiences the melting of glaciers leading to glacial lake outbursts, where the development of lakes can take decades, but the outburst can happen explosively.

The rate of change for some climate-related hazards may occur slowly enough that normal management systems can adapt and prevent a crisis from developing. Wildfire, which seems to be relatively uncommon in much of Central Asia, may be an exception. Changes in average temperature and

precipitation may contribute to a rapid increase in the number of wildfire events in some isolated parts of the region.

For either rapid or slow onset effects, the hazard analysis needs to consider the potential environmental, socioeconomic and political consequences. Climate data and trend analysis, climate modelling and hazard assessments can be time-consuming and costly, requiring accessible data and appropriate models, with extensive expert input. Fortunately, the number and diversity of climate change assessments, climate risk and hazard assessments and climate models have increased, providing a wealth of data for many countries and among international sources or organizations.

A summary of some of the more significant climate-related hazards in Central Asia is provided below.

4.1. Flooding and related hazards

Flooding is one of the most common hazards in Central Asia, takes many forms and can have locally significant impacts. River flooding occurs, but most of the major rivers in the region are heavily managed by dams, dikes and retention areas, and in the upper reaches the rivers run mainly through mountain terrain, leading to less damage than could happen in the flatlands.

An example is the Amu Darya River along the Tajik-Afghan border. The Tajik side of the river is more engineered than the Afghan side, and seasonal flooding is likely to be more severe in Afghanistan than Tajikistan. Afghan farmers are concerned that river protection works in Tajikistan are the cause of flooding in Afghanistan. The countries do, however, have a co-operation agreement on managing the Amu Darya/Panj River, but it does not directly regulate engineering works, flooding forecasts and public notification, or water sharing.

Flash flooding, landslides and torrential floods are common in the mountainous regions. Because of the heavy sediment and rock content in flash floods, they are often very destructive but this damage is usually confined to a small physical area such as a valley floor. Flash flooding and landslides are especially dangerous for hydropower generating facilities, power lines and waste storage areas.

For example, in Tajikistan in 1993, a temporary dam was destroyed, and other Rogun hydropower plant infrastruc-

ture under construction was damaged; subsequent landslides threatened the Baipazinskaya and Varzob hydropower plants. In the summer of 2015, flash flooding and landslides, caused by a combination of high temperatures, rain and sudden snowmelt, resulted in considerable damage in several parts of the country, paralyzing the most important roads, and destroying dozens of houses, bridges, pumping stations and irrigation channels.

In the south of Kyrgyzstan, in the spring of 1994, heavy rains resulted in a landslide that blocked the river in the area of the Maylusuu abandoned radioactive waste tailings. Some tailings reached the river, and a tank containing a toxic substance was destroyed causing a toxic cloud formation that posed an environmental threat to the whole of the Ferghana Valley.

Another type of flooding, which occurs more often in the flatter parts of Central Asia, is either due to rain falling on snow and frozen ground or rapid snow melt over deeply frozen ground. This flooding can result in large volumes of standing water in inhabited areas where this water can freeze and cause damage to structures, contents and infrastructure.

In parts of Central Asia, dams have been built on smaller rivers for domestic or agricultural use. Many of these dams were never designed for water flows from heavy precipitation or rapid snow melt and are not well controlled by central authorities. In March 2010 intense snow melt and torrential able to the impact of extreme weather events. Flash floodrains caused a dam failure upstream of Kvzvl-Agash, a viling and other flooding risk assessments are few to date. lage in south-eastern Kazakhstan, resulting in local flooding The expert panel for climate risks in Uzbekistan and other with significant economic damage and the loss of property assessments predict that population increases in the mudand life. Similar accidents have occurred in other countries. flow areas and increasing precipitation will lead to higher security risks. Also, areas exposed to flash flooding are likely to expand, mainly in piedmont areas. These examples show that human security and environ-

mental, industrial, transport and energy security are vulner-

4.2. Droughts

Taking into account the nature and area of distribution of Kyrgyzstan and Tajikistan have sufficient water to meet droughts in Central Asia, the region as a whole is unlikely to their needs even in years of drought and water shortage. face a large-scale drought. Droughts in the northern parts of but their energy security is reduced due to high depend-Central Asia are related to the Arctic, Siberian and Atlantic atence on hydropower and water flow. Turkmenistan and mospheric circulation systems, while in the southern regions, Uzbekistan have vast lands under irrigation, and high dethey can be caused by a variety of factors. Intensive climate pendence on external water supplies, and are particularly warming in the Arctic and the El Niño intensification in the Paaffected by droughts and water shortage.¹³ Uzbekistan excific Ocean may have an impact on atmospheric circulation, perienced extremely dry years in 2000, 2001, 2008 and but no conclusive evidence links droughts to these events. 2011.14 The summer drought in 2012 in Kazakhstan de-According to the expert panel for climate risks in Uzbekistan, stroyed grain crops on 1 million hectares, but did not pose global warming by 1.0-1.5°C may increase the number of days a threat to food security. In all countries, rain-fed croplands with droughts in the region by 15-18 per cent by mid-century. are most at risk.

4.3. Extreme weather events: Heatwaves, cold waves, hailstorms and dust storms

Central Asia experiences a range of extreme weather fieldworkers in southern Central Asia.¹⁶ Summer high heat events, with winter being dominated by blizzards and cold has affected pregnancies, and resulted in birth anomalies waves and summer by hail storms, heatwaves and dust related to exposure to summer heat late in pregnancy storms. Extreme warm or cold events, and frost, can also (Kayumova, 2013). In urban areas, the housing stock inoccur during the fall and spring, with a particularly damagherited from the Soviet era is not adapted to a hot climate, ing impact on agriculture and fruit and nut crops, as hapand the amount of urban green space is shrinking. Signifipened in Kyrgyzstan and Tajikistan in 2008 and early 2015. cant warming is likely to have health impacts in urban areas.

Hailstorms and dust storms form in the Pamir and Tien Extreme weather hazards are normal for Central Asia, even Shan mountains of southern Central Asia when local warm without climate change. The point is that in view of global air meets cold air. These storms can damage crops and warming and change in weather patterns, the frequency of property. The trend is towards fewer such storms in the some hazards will increase, while that of others will decline. mountains of southern Central Asia because global warm-While social, economic, agricultural, transport, governance ing is resulting in less cold air coming from the north.¹⁵ and other systems has been effective at managing these hazards in the recent past, an increase in number or duration The health effects of extreme heat can be serious. Highcould create unanticipated levels of damage and hardship. er temperatures, particularly in summer, are expected to Additional attention is needed to changes in health impacts, worsen the already difficult work conditions of agricultural particularly among the elderly, children and pregnant women.

¹³ Second National Communication of Uzbekistan, Second and Third National Communication of Turkmenistan

¹⁴ Drought Monitoring Centre Uzhydromet

¹⁵ Second National Communications of Uzbekistan and Taiikistan

¹⁶ Second National Communication of Tajikistan

4.4. Changes in the hydrologic cycle

In south-eastern mountain areas of Central Asia and the Aral Sea basin, water resources are expected to increase to a peak in mid-century, followed by a moderate decline, according to an average global warming scenario (PPCR, 2011). Changes in regional hydrology will depend to a great extent on climate change effects on glaciers and snowpack. The expected changes in the seasonal distribution of water (earlier flow peaks, summer flow decline and winter increase) will require better planning for the timing and amount of water available, especially in light of a growing population. Many smaller low-elevation glaciers are likely to melt and change the course of small rivers, which, especially in the southern parts of Uzbekistan and Turkmenistan, are more susceptible to global warming.

The good news is that, despite shrinking and retreating glaciers, water flow in large and medium-sized rivers in Cen-

tral Asia has not changed significantly.¹⁷ In some basins increased melting of glaciers and permafrost has raised water flow. Some experts believe that the little-known rock glaciers and alpine permafrost contain about the same amount of frozen water as the visible part of mountain glaciers, and this "invisible" part, can compensate for the adverse effects of warming, over a certain time period (Kotlyakov and Seversky, 2009).

Certain populations and sectors of the economy in the southern regions of Central Asia are especially sensitive to water deficiencies in dry years, and several consecutive dry years may threaten both security and survival. The general trend of increasing flow of high mountain rivers and major international rivers, notably the Amu Darya and the Syr Darya, can be expected to continue for another three or four decades.

4.5. Region-specific hazards: Avalanches and glacial flooding

4.5.1. Avalanches

While they could be considered as part of extreme weather, avalanches deserve special mention from a climate hazard perspective. The challenge with avalanches is that they can affect critical road traffic infrastructure in Kyrgyzstan and Tajikistan linking the north and south of each country. If climate changes bring about less snowfall, and fewer weather events that can generate avalanches, then the economic, social and political impact of this hazard would be reduced. But the opposite scenario is also possible.

4.5.2. Glacial lake outburst and retreating glacier floods

The number of glacial lakes is expected to grow as a result of climate change (Vilesov et al., 2006). Projected climate warming will affect the stability and properties of mountain rocks, permafrost and glacial moraines, which in combination with the intensified melting associated with climate change may lead to an increased risk of glacial lake outburst floods (GLOFs), but geomorphology is an important factor and conditions vary from place to place. In Kyrgyzstan alone, 70 GLOFs were reported between 1952 and 2007. There is increasing concern that glacial retreat associated with changes in climate conditions will increase the number of glacial terminal lakes, and cause lakes that are blocked by frozen dams to become active. The threat of GLOFs exists in numerous cross-border watersheds in eastern Central Asia. GLOFs also threaten heavily populated areas, most notably Almaty and Bishkek. The potential threat from GLOFs can be localized to specific glacial retreat conditions, and a lake that can give rise to a GLOF does not develop with the retreat of every glacier. Remote sensing and other monitoring provide a means to identify and monitor what will likely be an increasing threat.

The advance of glaciers can also be a threat. For example, in recent years Medvezhy Glacier in the Pamir rapidly blocked the riverbed to form a large lake that could have released its water suddenly with disastrous results. In Kyrgyzstan, near the largest gold mine, Kumtor, the advance of Davydov Glacier is mainly due to empty rock stockpiling on the glacier (Kuzmichenok, 2012). Modern satellitebased monitoring tools allow for recording the advances of glaciers and for taking appropriate action.

17 Second National Communication of Uzbekistan UNFCCC, Second and Third National Communications of Tajikistan

47

The vulnerability assessment, which includes an assessment of security implications, determines how climate change related hazards in combination with other cumulative pressures may affect the environmental, socioeconomic and political conditions, and how these in turn may affect security and stability within and across borders. Critical to the assessment is a consideration of climate change adaptation capacity - the potential for a system or a society to respond effectively to climate change - and resiliency; and how they apply to governments. institutions, key sectors (such as food and energy), infrastructure, social dynamics, income diversity and migration patterns at the local, national and regional level.

Some of the relationships may be fairly straightforward, and some may be highly complex. Floods or extreme cold waves, for example, may cause immediate human and economic losses (which may be difficult to estimate), may trigger an energy or food crisis and may threaten livelihoods. Changes in the hydrologic cycle, in contrast, may cause environmental degradation over a longer time period, with repercussions for the economy, and food and power production for the growing population in the coming years. The security implications may be far-reaching and complicated by a variety of other factors. (See Chapter 1, Methodology, for a complete description of the process.) The results of the assessments are presented below.

to the participatory assessment of climate change and security implications and vulnerability. Stakeholders from various line ministries, and academic and civil society representatives gathered to discuss the most vulnerable economic sectors and socioeconomic challenges posed by climate change as well as the implications for security. Participants examined the issues from the viewpoint of human security: this encompasses economic, social and political security, food security, personal and community security, and environmental security. The national consultations on climate change and security, held in Kazakhstan, Kyrgyzstan, Tajikistan and Turkmenistan in 2014, mentioned agriculture and water management among the common problems. Participants in Turkmenistan and Kyrgyzstan identified the energy sector, while those in Kazakhstan and Tajikistan highlighted the social sector as priorities. Discussions in Kyrgyzstan spoke about forest ecosystems, and in Tajikistan they pointed to the transport sector and industry, along with mountain ecosystems, as specific national issues. Consultations on climate change and security in Uzbekistan were held in conjunction with another meeting. In addition, the team of report authors consulted the latest information on climate risk in Uzbekistan, and applied that information throughout the report. A regional consultation meeting for Central Asia took place on October 6, 2015, in Bishkek, Kyrgyzstan, and was hosted by the Government of Kyrgyzstan and UNDP.

Within this assessment a series of national meetings in each country as well as a regional consultation meeting contributed

5.1. Structural, socioeconomic and environmental consequences of climate change

5.1.1. Changes in human and livelihood security

The Almaty region and some central and northern regions of Kazakhstan are recognized as being among the most vulnerable to climate change in the country due to a number of factors, but threats to human security perhaps are most found in the piedmont and mountain zones. Floods due to rapid snowmelt and heavy rains in many inland areas also pose a threat to people and property. In the long run, climate change will lead to the decline of crops yields and pasture degradation in vulnerable areas, and water security will be jeopardized.

In the southern Kyrgyzstan mountains and the Ferghana Valley, unpredictable weather events affect communities reliant on cash crops such as apricots, nuts and cotton, as well as those relying on subsistence crops such as rice and grain. Rolling losses can affect entire provinces and lead to grievances and dissatisfaction with poverty remaining high. Nomadic communities in the interior and high mountain pastoral communities have suffered cattle losses related to winter weather. Kyrgyzstan, with natural areas harbouring bubonic plague, is concerned that climate change could affect the spread of this disease or lead to an uncontrolled outbreak.

In southern Tajikistan, flooding and flash floods due to heavy rain, heatwaves and snow melt alternate with droughts, and aggravate challenging conditions in the area on the insecure Tajik-Afghan border. Tajikistan is small enough that largescale severe weather events such as heatwaves, heavy rains and snowfall can affect virtually the entire country

deserts and steppes, with implications for transhumance at once, and is therefore vulnerable to an energy or food crisis, the collapse of transportation or other misfortune. and crop production.

Between 2007 and 2010, a series of unrelated events -A higher population density and the physical limits of the frequent power shutdowns, sharp fluctuations in world surrounding mountains combine to increase the competiand local food prices, and the global economic crisis - aftion for water, land and pastures in southern Kyrgyzstan, fected the security of many households in Tajikistan and where ethnic differences are present. Climate change adds Kyrgyzstan, and highlighted their vulnerability to a mix of a layer of uncertainty to this mix. Moreover, the change in natural and economic shocks. high-elevation agricultural areas, such as fruit and nut forests, may result in a change of residence for people who Turkmenistan's ample public benefits and financial reserves rely on the production of these forests. A shift of high-eleengender confidence in the future, but the country remains vation vegetation zones may prompt inter-community disvulnerable to the vagaries of weather impacts, especially in putes over resources in bad years.

the coastal areas of the Caspian Sea and in the hot south. Communities in the Turkmen Aral Sea region suffer from insufficient or poor quality water supplies. Along the border with Afghanistan, apart from insecurity risks, the country is threatened by insect infestations, malaria and dust storms.

The Uzbek government is a leading employer and insurer, with a variety of public benefits, but the populated areas of Karakalpakstan, the Amu Darya delta and Kashkadarya oasis are vulnerable. In these areas, even without climate change, vulnerability to water shortages, drought and land degradation is quite high. A warming climate only adds to the stress.

Turkmenistan provides strong support for its agriculture sector, but 90 per cent of the country's water supply originates At the regional level, three kinds of areas face potential outside its borders, and climate change pressures may aflivelihood insecurity - coastal and delta communities with fect ongoing water supply and security. Nomadic communiuncertain water supplies and water-related risks; interior ties face climate-related uncertainties that may pose a chalareas that are neglected by central systems and that have lenge to survival in the desert. A small change may make all the difference in a desert well or a salt flat, and if wells dry up limited capacity to plan; and populated piedmont areas that rely on the production of cash and subsistence crops, esor vegetation changes, competition and tensions may rise. pecially on rain-fed lands.

5.1.2. Additional pressures and competition over scarce natural resources

The physical size of Kazakhstan compared to the size of its population means that the country has not yet faced with the highest population pressure in Central Asia and a history of tensions, this is a potential problem area. The significant pressure on its natural resources. In addition, national statistics show that water use is not growing in effects of climate variability on the socioeconomic mix of lockstep with population growth and economic developchallenges appear to be uncertain, but of potential concern. ment. Water resources are, however, unevenly distributed in the country, and about half of Kazakhstan's water supply The Central Asia countries and densely populated oases originates outside the national borders. These supplies are dependent on external water supplies are likely to expecovered by agreements, but the effects of climate change rience the most climate-related uncertainty and concerns on water resources outside the country is likely to become for scarce land and water resources, and the countries the main source of future pressure on the country's water may not have much influence on the response to climate supply. In addition, climate change may affect the country's change in the source countries.

The situation is similar in Tajikistan where the habitable area is circumscribed by the mountains and where population growth is increasing population density. About 75 per cent of the population lives in rural areas and depends on natural resources. Long-term climate projections and modelling results suggest that Tajikistan's traditional crops will move 500 m up in elevation by 2050 – an outcome that will require a decision about whether to try to move with the crops or change to other crops or climate-adapted varieties.

With its high population density in irrigated oases, Uzbekistan has already experienced a drought that forced a temporary displacement that was managed in a peaceful, controlled manner. The Ferghana Valley is the main area of competition for natural resources in the country, and At the international level, water shortages may motivate. if not oblige, countries to cooperate. Thus, in the dry, lowwater years co-operation and balanced water management should ensure water security and survival.

Efficient and adequate management may be the most effective solution to growing water deficits. Nomadic and agriculture communities, despite being well adapted to varying weather conditions, may have to make long-term adjustments in light of climate change.

5.1.3. Changes in agricultural productivity and food security

Most large-scale adverse impacts of climate change on agriculture in the region are expected in Kazakhstan, particularly in its northern grain growing areas, the breadbasket for Central Asia and other countries. Droughts, heatwaves and other weather extremes could cause crop failures. Climate change can also reduce the yield. At this stage, however, food security is not a cause of concern. Social protests in this part of the region provoked by extreme weather events and crop failures seem unlikely.

Relatively stable water flows that feed the fertile areas in the north of Kyrgyzstan, currently and in the medium term (until 2030), can meet the needs of agriculture, even in warming conditions. Economic growth and higher population levels will increase the burden on resources. Water availability issues in the south are more serious than in the north. In addition, the southern regions are more prone to the devastating impact of floods, landslides, hailstorms, frost and other hazards. The mountain slopes used for agriculture are subject to extensive erosion in some places. Climate modelling indicates that heavy rainfalls may increase and, as a result, worsen soil erosion.

The southern regions of Tajikistan are characterized by hot weather and more hazardous agricultural conditions compared to other densely populated areas. In addition to drought, floods and flash floods cause a lot of agricultural damage, destroying irrigation canals, pumping stations and gardens. Locust infestations may occur on a grand scale. In the context of climate change, agriculture in Tajikistan could face growing uncertainty, loss of crops and increasing degradation of arable land.

Turkmenistan and Uzbekistan have the largest tracts of irrigated land in the region. Timely and efficient water supply, field management and soil fertility largely determine the vield. Water scarcity and changes in river flow, and respectively, water supply patterns under the influence of climate change are major threats to irrigated farming. Uzbekistan continues to expand rain-fed agriculture on land most vulnerable to the effects of climate change, and where hot weather spells can significant cause crop losses. In addi-

tion, climate aridity, a drop in precipitation and increasing heat in the central and southern deserts increase the risk of desertification and soil salinization.

In terms of future food security in a changing climate, a joint assessment of the World Food Programme¹⁸ and the United Kingdom Meteorological Agency offers a few scenarios of global emissions and the implications for the climate system and adaptation measures (Met Office, 2015). In almost all scenarios, the southern regions of Central Asia and neighbouring Afghanistan are likely to experience an increase in stress and threats to food security. For instance. "medium" emissions and "moderate" adaptation may result in 15-25 per cent deterioration in food security.

5.1.4. Economic changes

Industrialized countries are adopting new energy technologies and developing countries are advancing this trend. The accelerating development and introduction of alternative energy sources around the world, the global oil glut and the implementation of the Paris Agreement are providing incentives for increasing clean energy capacity, new economic models of growth and development, and the gradual reduction of national economies' dependence on production, export, import and use of oil, gas and coal.

Kazakhstan has developed legal instruments, government programmes and incentives for the development of clean energy and a green economy. Despite the difficult circumstances, the country can become the Central Asia leader in clean energy, driven by goals and actions on climate change and renewable energy development.

Kyrgyzstan and Tajikistan are using their hydropower potential for electricity generation, but their access to the electricity markets is dependent on weather and climate. Both countries are particularly vulnerable in winter, when the actual hydropower potential is reduced, and during long cold waves the amount of energy produced is insufficient to meet domestic demand. Energy deficits, along with severe weather events, lead to major losses in agricultural production and trade. The countries plan to develop both small and large hydropower for sustainable economic development and low levels of greenhouse gas emissions. In order to increase energy security, they also plan to boost coal production for thermal power plants.

Turkmenistan's economy relies on the oil and gas sector and is, consequently, little exposed to the risks that may accompany climate change. In view of the giant gas reserves, the country does not plan large-scale projects to develop alternative energy sources. Uzbekistan is the region's largest agricultural producer, and its diversified economy is guite resistant to shocks, including weather and climate impacts. Moreover a growing population, energy shortages and the need for economy modernization have created the high climate risks, the situation in both countries is currently basis for a solar energy boom. not a matter of concern.

Mountainous countries that rely on hydropower will likely Droughts in Uzbekistan and Turkmenistan caused tempocontinue to feel the effects of climate change, including rary displacements and migration, but the situation has imthose for the electricity market. Other countries have a proved and the displaced persons have returned. Climate wide variety of energy sources, and their energy systems change is likely to bring subsequent droughts and a dry and macroeconomics are less vulnerable to weather and climate, and displacements may become permanent miclimate factors. Climate change goals and growing energy grations. At this stage, it is hard to estimate how such processes may affect social tensions. needs, however, will help increase the share and volume of alternative sources in their energy mix.

5.1.5. Social tensions

As a country with middle level income by international standards, Kazakhstan tries to achieve a balanced income distribution. The country faces no obvious cases of weather shocks or climate change that may trigger tensions. Water shortages or extreme weather events and natural disasters can disrupt lifestyles in some communities, but so far have not led to social unrests or tensions. Even though certain areas are especially vulnerable to climate change. Kazakhstan faces little risk of losing control over the situation.

Social tensions that previously resulted in coups and revolutions in Kyrayzstan can be still felt in society at large. but successful parliamentary elections in 2015 offer hope for stability and resilience in the current socioeconomic and political system in Kyrgyzstan. Recollections of ethnic clashes in the south of the country are still painful, but much has been done to support peace and unity. There are concerns about repeated clashes in the Ferghana Valley over access to limited natural resources, and climate change only adds to the stress. The 2015-2016 economic crisis, which originated in Russia and Kazakhstan, may have implications for Kyrgyzstan.

Southern and central regions of Tajikistan and the Pamir 5.1.6. Infrastructure vulnerability valleys repeatedly experienced social and economic difficulties due to crop losses, extreme weather and climate events, and security threats. In Tajikistan, many men The oil and gas pipelines and production facilities in the are outside the country as migrant workers, relieving the Caspian Sea areas of Kazakhstan and Turkmenistan are pressure on natural resources and maintaining family invulnerable to sea level rise, storm, wind and ice events comes. The potential for social tensions provoked by poor and other weather extremes, and both countries have reharvests, rising food and energy prices, natural disasters sponded to these hazards with research on climate risks to and income losses has been estimated until recently as critical infrastructure, and have produced relevant recomvery low. But as in Kyrgyzstan, the knock-on effects of the mendations economic crisis in Russia and Kazakhstan, and the recent changes in migration policy may lead to a mass return of Kyrgyzstan and Tajikistan are concerned about climate efmigrant workers and increase the pressure on labor marfects at high elevations and how these effects increase the kets and natural resources. risks associated with tailing dams. Existing water infrastruc-

With available resources, strong social support systems and relatively tight control over society, neither Turkmenistan nor Uzbekistan has yet experienced any tensions related to climate change. Even though there are areas with

Policy-makers and people in Central Asian areas bordering on Afghanistan are concerned about security risks coming out of Afghanistan and the growing influence of fundamentalism, including the so-called Islamic State in the Middle East. Though these concerns have nothing to do with climate change, they should be accounted for in the analysis of security risks.

The impacts of climate change can be different for men and women. In rural areas in the mountain countries in particular, where many men work abroad and women take care of the families, women and children are more vulnerable to climate change. Usually the women are responsible for provision of clean drinking water and food for the family, household and animals and the time spent on these tasks is increasing. In the absence of men, women take over such basic tasks as irrigation and the other responsibilities of subsistence agriculture. Additionally, heatwaves and cold waves combined with unreliable energy and water supplies mean a high risk for pregnant women.

Gender differences in climate politics are of special interest. For example, in Kazakhstan and Kyrgyzstan, women are involved in decision-making, and often are among activists and experts on climate change. In Tajikistan and Turkmenistan, policies and decisions related to climate change are mainly in the hands of men.

ture – from village irrigation systems to major power plants - faces climate hazards, too. New projects are subject to climate-proofing, but the existing facilities are vulnerable.

¹⁸ http://www.wfp.org

In the mountains of Uzbekistan, the risk of avalanches is present, but the government minimizes the risk through meteorological warnings and protection for sensitive infrastructure.

5.1.7. Changes in the spread of diseases

In recent years, southern Central Asia has experienced significant locust infestations. Climate change may worsen the conditions, but the lack of controls is a larger concern. Changes in precipitation may influence vegetation stages, and changes in temperature may affect activity levels. The wind may limit or increase mobility.

Prompted by increasing temperatures, some types of diseases are very likely to be spread more quickly, thereby increasing the risk to human health and wildlife. Heat stress contributes to cardiovascular disease, and warming may increase the risk of malaria. Torrential rains in areas with inadequate water supply and sanitation systems may increase the risk of infections transmitted by water – typhoid fever, salmonellosis and dysentery, for example.¹⁹

5.1.8. Changes in income and poverty

Worldwide, experts and leading organizations dealing with climate change issues recognize that poor countries will suffer more from climate change impacts in part because they have less capacity to prevent or adapt to the changes. The groups most vulnerable include elderly populations, those living in rural areas, and those with below-average incomes and living standards. There seem to be little or no comparable data or findings specifically available for Central Asia.

Given the large proportion of the rural population with low income in Tajikistan, Kyrgyzstan and Uzbekistan, extreme

and adverse weather and climate factors can raise poverty levels, or further reduce incomes of many families and worsen their food and economic security.

5.1.9. Changes in migration

Short-term displacements occur in the region mainly as a result of extreme weather events. Areas with high population density need to become particularly resilient to climate change. The spread of disease is faster and the consequences of water or food contamination are graver because more people are potentially exposed to the hazards. The more crowded the living conditions are, the more vulnerable the people will be to whatever hazards are present.

Migrations and large-scale displacements caused by climate factors in Central Asia remain a poorly studied issue. Still, the deepening of the humanitarian crisis in the Middle East is an indicator of the role and knock-on effects of climate change on conflict escalation.

The increase in extreme weather events and disasters is likely to increase short-term displacements and migration, and the degradation of the ecosystems that sustain livelihoods is expected to accelerate both seasonal and long-term migration. Whether the causes are economic or environmental, migration has been an effective strategy to maintain stability and reduce poverty and vulnerability in the region. In the context of climate change, migration and displacement may become a part of an adaptation strategy. The question of whether or not the destinations can continue to accommodate new migrants remains open, and the additional stress that a growing population puts on local resources is an important consideration.

5.2. Adaptive capacity

Adaptive capacity typically includes social and economic measures such as education, poverty levels and diversity of income, along with institutional capacities related to governance and management of natural resources. Technology exchange and external assistance play major roles, as not all countries have the financial capacity to engage in economy reforms to combat climate change. Ecosystems, regions, countries and economic sectors with resilience and a high capacity for adaptation are less vulnerable to climate change, and strong well-balanced economies and effective governance improve adaptive capacity, while healthy ecosystems ensure higher resilience.

5.2.1. Financial capacity

Financial assistance for climate change projects across different sectors in Central Asia is becoming a more prominent

ing climate change awareness and actions in the region, emphasizing the climate mitigation priorities of the EU. The EU supports political and technical co-operation on climate and the environment and bilateral and regional technical aid projects, grants and investments. Development agencies of Germany, Switzerland, Japan, the United Kingdom and the United States often integrate climate change into the development projects they sponsor.

part of the work of development banks, the United Nations

and other donors. The European Union is a major sponsor

for climate change assessments; it has representatives in

all the Central Asia countries, and is interested in promot-

Kazakhstan allocates considerable support measures for a green economy and the development of clean energy, and EXPO-2017 on the energy future is an example of the Kazakh commitment. For the other countries in the region,

the effectiveness of their measures to implement the Paris As members of the UNECCC, all Central Asia countries Agreement will depend largely on external aid. Uzbekistan have the appropriate institutions and focal points to meet became a leader in attracting investments in the Clean Dethe obligations of the Convention. Kazakhstan, Kyrgyzstan and Taiikistan have special departments and centers for clivelopment Mechanism of the Kvoto Protocol, in addition to mate change, working with both national and international major international investment in clean energy and finance measures from their own fund for reconstruction and departners. In Turkmenistan and Uzbekistan, experts on clivelopment, but for water and soil conservation, climate risk mate and UNFCCC obligations are well integrated into the assessment and implementation of demonstration technoldecision-making system, and work as one team. ogy, the country relies on aid.

In Kazakhstan, the government transferred the climate Prospects and realities of large-scale international financchange function to the Ministry of Energy, and some foring of climate measures are of great interest of all countries estry functions to the Ministry of Agriculture. The state comin the region and give the impetus for taking actions, but pany Jasyl Damu, created after the transformation of the they also have to develop the potential that is necessary for Kazakh Research Institute of Ecology and Climate in 2013, the effective implementation of these measures. deals with greenhouse gas inventories, carbon emissions trading, and climate change assessments, and supports Until recently the Global Environment Facility (GEF) has decision-making on climate change. Nazarbayev University been the major source of international environmental and in Astana is part of a global network of climate technology. climate funding. The Green Climate Fund (GCF), estab-The Green Academy provides training to civil servants, replished in 2010 as accessory to GEF, has already accuresentatives of enterprises and NGOs on climate change. mulated substantial initial funds and started giving grants Civil society activists work on climate change issues and and loans in 2015. Other climate funds support projects in often work with government agencies providing advice on Central Asia help address climate change concerns while regulatory and technical issues, acting as climate analysts strengthening their economies, reducing poverty and imand managing projects at the local level.

proving environmental performance.

Kyrgyzstan's high-level Climate Change Co-ordination 5.2.2. Institutional capacity Commission, which is chaired by the First Deputy Prime Minister, ensures inter-agency co-ordination on climate The countries of the region dispose over basic institutional and related issues. The membership of the Commission incapacity to plan and implement climate change measures, cludes heads of key governmental agencies, with the State with some countries having stronger capabilities than oth-Agency for Environmental Protection and Forestry (lead ers. Following the adoption of the Paris Agreement, all governmental body for climate change) acting as its secrecountries need to enhance their institutional capacity, and tariat. Practical support to the work of the Commission (and may need to direct more efforts to attracting and using inthe agency on climate matters) is provided by the Climate ternational aid. Change Centre, which works at arm's length to the Agency and is considered the main climate change think tank.

As the only regional organization with all five Central Asia states as members, the International Fund for Saving the The climate network of Kyrgyzstan, coordinated by the civic Aral Sea serves as a political structure for discussion and foundation UNISON, is another vehicle to promote and coordinate climate change action among NGOs. On the local management of regional environmental issues. The IFAS level, five Kyrgyz cities (as of February 2016) have signed Executive Committee rotates among the capitals of the the Covenant of Mayors on climate change. The Kyrgyzmember countries, and at the time the assessment was being completed was based in Ashgabat, Turkmenistan. Russian Slavic University and the Kyrgyz National Univer-The IFAS Aral Sea Basin Program - which is reviewed and sity provide climate-related training. approved by the countries - serves as a long-term action programme on sustainable development of the region and The leading Tajik authorities with climate decision-making takes climate change into account. The organization has responsibilities include the Executive Office of the Presilaunched regional climate assessments and has spondent, the Committee for Environmental Protection and the sored glacier research, but its efforts to secure international Agency on Hydrometeorology with its Climate Change donor support for climate change funding have been more Center. The Ministry of Energy and Water Resources is one of the key players in implementation of national climate passive than proactive until recently. change measures in the energy sector and water sector In 2015, the World Bank and IFAS reached an agreement adaptation. NGOs are active promoters of innovations and on CAMP4ASB - the joint implementation of a major reinternational developments in domestic climate actions gional climate change programme for the Aral Sea Basin. and policy through the climate change network. They often work on practical local activities, education and awareness.

¹⁹ Second National Communication of Taiikistan

The institutional framework for addressing climate change in Turkmenistan consists of a number of ministries and agencies. Until recently, the Ministry of Nature Protection and the Institute of Deserts provided analytical support. (During the process of this assessment the Ministry of Nature Protection was being reorganized into the Nature Protection and Land Resources Committee.)

Uzbekistan's key state players for climate change are the hydrometeorological service under the Cabinet of Ministers, the Ministry of Water and Agriculture, the Ministry of the Economy and other environmental authorities. Uzbekistan also has an inter-agency co-ordination structure that coordinates efforts to develop policy documents such as the low-emissions strategy. On the local level, NGOs are actively participating in the implementation of projects on water and soil conservation technologies, small renewable energy sources, health and education issues.

5.2.3. Regional processes

Several regional processes, agreements and organizations have the potential to contribute to the collective ability of the Central Asian countries to respond to climate change challenges.

Two commissions under IFAS serve the main priority areas of the organization. The Interstate Commission for Sustainable Development (ICSD) assesses regional environmental conditions, and coordinates the planning and implementation of regional environmental and sustainable development programmes and projects. The Scientific Information Centre of the ICSD is based in Ashgabat. The Interstate Commission on Water Co-ordination (ICWC) consists of the national water authorities, and determines water allocations and conducts basin-wide water management in the Aral Sea basin. The Scientific Information Centre of the ICWC is located in Tashkent and maintains a water database. The Amu Darya and Syr Darya Rivers have basin water organizations. These organizations are not basin commissions.

The Framework Convention for the Protection of the Marine Environment of the Caspian Sea (the Tehran Convention), the five-party agreement on the saving the Aral Sea and the Regional Environmental Action Plan are examples of regional efforts to protect the shared environment, though climate change is not a key issue under their scope. Figure 9 provides an overview of regional co-operation on climate change and the environment.

A number of regional centres have been established in the region to serve the needs of environmental, water and climaterelated co-operation. The Regional Environmental Centre of Central Asia (CAREC) based in Almaty, Kazakhstan, collaborates with governmental and non-governmental partners, maintains national offices in each of the countries and is implementing climate change projects across the region. Other regional centres based in Kazakhstan - on hydrology (under IFAS) and on glaciers (under the United Nations Educational, Scientific and Cultural Organization) - are supposed to collect and disseminate data and knowledge of regional scale and significance, but currently limit their activities to a subregional level. The Regional Mountain Centre of Central Asia (RM-CCA under ICSD) based in Bishkek, Kyrgyzstan, promotes co-operation for the protection of mountain ecosystems and now focuses its activities on climate change impacts in the mountains and on experience exchange on adaptation. The Central Asia Institute of Applied Geosciences (CAIAG), also based in Bishkek, cooperates extensively with scientists from the region and abroad on glacial lake outburst flood risk assessment, monitoring of global environmental changes in the mountains and other remote assessments. Tashkent hosts the Regional Centre on Renewable Energies (under ICSD). Other planned regional centres include the Central Asia Centre for Disaster Response and Risk Reduction (Almaty), the Regional Drought Management Centre (Tashkent) and the Regional Centres on Climate Change and Green Technologies (Ashgabat and Astana respectively).

One challenge faced by the regional centres in Central Asia is that many of them have not been able to sustain a regional focus past their initial funding stage. International donors provided the support to initiate the centres, and the centres that remain dependent on outside funding are vulnerable: when funding is low, the centres tend to shift their focus to the host country and serve national rather than regional interests.

The North EurAsia Climate Centre in Russia conducts climate monitoring, collects data throughout the region, maintains a climate change information platform and publishes regular climate bulletins covering all CIS countries.

Within the UNFCCC, the small mountain countries of Central Asia - Tajikistan and Kyrgyzstan - have joined with Afghanistan and Bhutan to form a Group of Mountain Landlocked Developing Countries to discuss common concerns and progress within the convention. Speaking as a group gives the countries a stronger voice in UNFCCC negotiations, and helps raise the profile of the participants.



•6•	Predominantly international funding of measures against climate change	RUSSIA	Members of the Framewor Marine Environment of the
•6	Predominantly domestic funding of measures against climate change	UZBEKISTAN	Members of the Internatio the Aral Sea and the Aral S
	Regional (international) centre National centre	AFGHANISTAN	Aral Sea basin riparian sta regional agreements. Kyrgyzstan: participation in suspended since May 201

Figure 9: Climate change actions and regional environmental co-operation

5.2.4. Resilience

By modern standards, Central Asia's water, agriculture and energy efficiency, except for a few areas, is relatively low, and provides ample room for low-cost improvements with available technology. Political will and economic incentives can clear the way for a transformational change at the national level and across the sectors towards low-carbon, climate-friendly and sustainable development. The provision of proper insurance, the introduction of improved crop varieties and conservation of the local genetic resources can bolster resilience at the local level.

ork Convention for the Protection of the he Caspian Sea (Tehran Convention)

- ional Foundation for Saving l Sea basin programme
- state, not a member of the
- in the Aral Sea-related processes
- Many recent studies find that agricultural pricing policies are ineffective because farmers have too little money to take advantage of financial incentives. Persistent poverty among the rural population may become a destabilizing force, but affordable technical approaches to adopting new agricultural practices, combined with information on climate change, may produce incremental progress towards economic security in rural areas. Such a strategy may prepare farmers for drought years, and may introduce improved crop selection, more crop diversity and more effective crop rotations.

Members of the UNFCCC Group of

Mountain Landlocked Developing

Seas lakes rivers or river basins covered by

regional cooperation agreements

Countries

Major mitigation activities

Major adaptation activities

Even small-scale, but regular and extensive, reforms in energy efficiency may pay big dividends, and ongoing development of renewable energy potential - including hydropower – would reduce fuel consumption and emissions and improve run-off regulation and adaptation potential. Water pricing reform remains a sensitive subject, but could produce essential improvements in efficiency and change water management practices both at the national level and among the farmers. Hydrologic monitoring, reliable water use statistics and the transparent and timely sharing of data would aid planning and reduce conflicts. Improved agrometeorological services could provide early warnings in case of drought. The previous success of the international community in providing independent assessments and mediation to alleviate tensions related to hydropower developments in the region may provide a model for future assistance. Growing regional experience in assessing ecosystem services can help in the implementation of innovative economic mechanisms of nature management and environmental solutions between upstream and downstream imbalance.

Joint efforts aimed at mitigating climate change risks for regional security in hotspots will help to reduce the tensions, but strategies, approaches and adaptation measures should take into account links with other vulnerable sectors and communities, in order not to harm adaptation elsewhere.

The education of the population, mainly children and young people, as well as farmers and public associations can be a good way to motivate to action, and to demonstrate new and alternative technologies for enhancing resilience and improving water, food and energy security and availability. Awareness-raising and planning measures can reduce the risk and damage of natural disasters. Climate change considerations should be a part of implementation of major new infrastructure projects. These steps would move the countries of the region in a direction consistent with the global momentum for a green economy that would maintain competitiveness.

The adoption of the Paris Agreement and global Sustainable Development Goals in 2015 and their implementation are the obligations of all countries. Soon the countries in the region will determine exactly how they can participate in achieving these objectives. The elevation of climate change to the highest political level and the prospects for significant international financial support create a good basis for the implementation of the measures. Moreover, raising awareness, improving knowledge and developing motivation for action at all levels lay a foundation for long-term success.

5.2.5. National climate change policies and plans

All countries of the region have developed national strategies and actions plans on climate change and a low-carbon economy, and have launched projects on mitigation and adaptation. Kyrgyzstan's Climate Change Co-ordination

Commission is probably the best example in the region of the elevation of climate change to the top policy level of regular discussion and decision-making through interagency integration. In 2014, Kazakhstan established the Council for Sustainable Development for better inter-agency co-ordination and cross-sectoral integration measures, including climate issues. Tajikistan's Secretariat of the Pilot Program for Climate Resilience (PPCR), funded by the Asian Development Bank, is an example of a large donorfunded coordinating entity for climate projects.

As the host of the seventh Environment for Europe Ministerial Conference in 2011, Kazakhstan set a national direction towards a green economy, and allocated substantial budget resources to implement its ambitious environmental plans and reforms. The Concept of Transition of the Republic of Kazakhstan to Green Economy adopted in May 2013 takes a long-term (until 2050) strategic approach to promote best available technologies, introduce new financial mechanisms and incentives, improve environmental performance of all key economic sectors and curb greenhouse gas emissions in the energy sector. The greenhouse gas emissions trading system and the National Plan deserve special attention.

This green economy approach builds on previous government programmes, such as the Green Country programme, which promoted active afforestation, and the Green Growth programme, which helped develop Integrated Water Resources Management and solve some of industrial and household waste issues. Currently supported by the European Union and supervised by the Water Resources Committee under the Ministry of Agriculture, the green economy model is being implemented in the water sector.

International development players in co-operation with the Central Asia Mountain Partnership have contributed to improved pasture management practices in Kyrgyzstan through participatory and community-based approaches that reduced pressure on grazing lands, improved breeds and introduced a flexible pasture management system (University of Central Asia et al., 2012). These measures can contribute to pasture adaptation to climate change. In light of the poverty in the country, the Kyrgyz government adopted a policy to keep energy prices low. The country produces and sells hydropower at the lowest cost in the region, but the problem with low tariffs is that the pricing does not allow for the necessary maintenance and upgrades and creates disincentives for investors. A transparency initiative in the country's energy sector may promote future reforms.

As a result of its World Bank ranking of vulnerability to climate change, Tajikistan was invited to participate in the Pilot Program for Climate Resilience, an initiative designed to help countries adopt a climate-resilient development path, and to increase awareness of climate change. The PPCR budget of Tajikistan grew to US \$150 million, and funded projects in hydropower, agriculture, land use and other sectors. Through participation in the PPCR projects, Tajikistan has become a pioneer in the region in incorporating climate change considerations into planning related to key economic sectors, and in linking outside investments to long-term climate effects.

The State Program for the Study and Conservation of Glaciers, the only one of its kind in Central Asia, combines research and practical approaches. Tajikistan is also the first country in Central Asia to establish a water co-operation agreement with Afghanistan on the management of water resources of the Panj River. The current bilateral co-operation process focuses on hydrology and the environment. Uzbekistan has developed, with UNDP support, legislation to revise energy efficiency building codes, prepared a climate hazards profile and initiated the national low-carbon development strategy. In the energy, chemical and gas sectors, as well as in agriculture and water resources, managers are engaged with climate change impacts, adaptation measures and prospective projects.

In 2012, Turkmenistan participated in the United Nations Sustainable Development Conference Rio+20. The country takes climate change seriously at the highest political level, and has recently demonstrated leadership in the region by offering to host a regional centre on climate change adaptation and climate technologies under the auspices of the United Nations.

6. CLIMATE CHANGE AND SECURITY HOTSPOTS

Climate change and security hotspots are areas with on- threaten infrastructure or livelihoods, or compromise security going tensions or environmental concerns where climate change is expected to undermine social or economic stability,

by exacerbating political or social tensions, conflicts or instability.

Defining climate change and security hotspots

This project identifies and assesses climate change and security hotspots across Eastern Europe, Central Asia and the Southern Caucastus. These hotspots are identifiable in geographic terms, and are characterized by ongoing tensions, environmental concerns or both. In each of these hotspots, climate change through one or more pathways is expected to undermine social or economic patterns, threaten infrastructure or livelihoods, or compromise security by exacerbating political or social tensions, conflicts or instability. Areas with weak institutions or lacking the effective mechanisms for transboundary environmental and security co-operation are especially vulnerable.

The analysis of hotspots, which has been discussed with stakeholders in the countries during several consultations, recognizes the value of natural resources both economically and in terms of security, and considers the tensions associated with the value of resources. Such tensions may arise from criminal activity conflicting with legitimate uses or from questions of who can use a resource, and how. How climate change may affect these situations is of particular interest.

The hotspots included here reflect the judgement of the project analysts and the stakeholders, as well as the outcomes of the national and regional consultations conducted between 2014 and 2016. The analysis considered the followina:

- · Existing or prospective vulnerability to climate change
- · Existing instability or security risks
- Analytical conclusions regarding the connections between climate change and security

~

00

Cher existing political, socioeconomic and environmental factors \Box \bigcirc



3

 \bigcirc Π \cap Г climate and security thotspots are regional in nature. The Ω. Regional hotspots have regional security implications, and may extend across ecosystems in more than one counmountainous and densely populated areas, the southern 000 periphery of Central Asia (the border with Afghanistan) eetry. The Central Asia regional hotspots include densely populated areas, remote areas on the Afghan border, high serve special attention. Figure 10 provides an everyiew of ø° mountain areas, and transboundary waters. The transthe hotspots in the region. $\langle \rangle$ ~o © Ö $\langle \gamma \rangle$ Õ ىر 90 ، boundary waters include seven specific areas. All of these \bigcirc 0 Õ \bigcirc d-0 Õ 8 \bigcirc \bigcirc \bigcirc \bigcirc \bigcirc Π \bigcirc \bigcirc Ö $\langle \gamma \rangle$ \Box (Õ \bigcirc \square \bigcirc <u>۲</u> Õ 0 Õ Õ \bigcirc \bigcirc Õ ΩΠ Ø ° 🛛 \bigcirc $\langle \gamma \rangle$ \Box $\langle \gamma \rangle$ 7 5 Ö Π \bigcirc \bigcirc Φ Õ 00 0 \cap Π 0 즶 \square Ο Π Ο ŝ ОĽ Õ 0_0 \bigcirc Æ \bigcirc Õ Õ 000 \bigcirc \bigcirc Õ \bigcirc Climate Change and Security in Central Asia Regional Assessment Report ____O Ο οĢ 000 0 °° Ö Ο $\langle \rangle$ \bigcirc

AZERBAIJAN ** UZBEKISTAN TURKMENISTA Tehran

۳

Climate change and security hot-spots in Central Asia

 \bigcirc

 \bigcirc

 \bigcirc

 \bigcirc

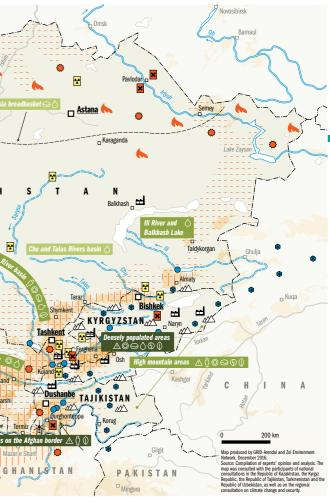
{^}


Go

Republic of Kazakhstan, Kyrgyz Republic, Republic of Tajikistan, Turkmenistan and Republic of Uzbekistan

۲

	Categor	y of security implication				
	Δ	Social insecurity				
	Ô	Human health insecurity				
_	Ø	Conomic and livelihood insecurity, damage to infrastructure		De	opulatio	-
	Q	Food insecurity	0		nhabitar	
	٥	Water insecurity, water resources scarcity		G	5	۲ و
	9	Energy insecurity				
	Û	Land degradation, biodiversity, cultural and natural heritage				
		کیہ Densely populated and industrialized regions near mountains: environmental stress, water and energy insecurity				
		Desertification				
	_ ^^	High mountain areas at risk: energy insecurity@najor ecosystem changes, natural disasters, infrastructure damages	7	5	Locust i potentia and new	al r
口 0	·**	Caspian Sea: risk of flooding due to sea level fluctuation	Ċ	Ħ	Hazardo	
	•	Fire-prone area	I	×	Storage	of
	0₿ {	Savere orought impacts			pesticid	
	🏠 Figu	Climate change and security hotspots				
		-0		0		
	\bigcirc	0 ⁰				





6.1.1. Densely populated areas

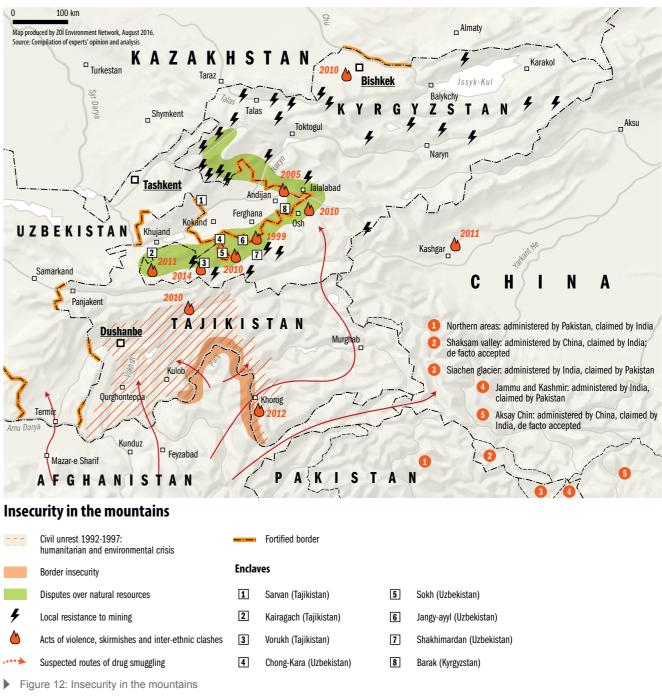
One of the most problematic densely populated regions is the Ferghana Valley – shared by Uzbekistan, Kyrgyzstan and Tajikistan – where people historically traded broadly across borders and pursued agriculture business (See Figure 11). Roads and irrigation channels criss-crossed borders that were only nominal during the Soviet era, but after independence they became cross-border routes. The

countries imposed new travel and trade restrictions and intensified the restrictions in recent years. In the past five years, major Uzbek-Kyrgyz ethnic clashes have occurred in Osh and Jalalabad in southern Kyrgyzstan, and over the same period Tajik-Kyrgyz clashes occurred mainly in enclaves, disputed borders and roads. In many of these cases, the underlying causes included trade and access to roads, pastures, land and water.



Enclaves are making an already difficult life harder. With the advent of border fences, trenches and armed guards, these isolated communities in the Ferghana Valley have become even more isolated and marginalized resulting in vulnerability and insecurity. Piedmont areas of the Ferghana Valley in all three countries have unattended and obsolete storage facilities of hazardous mining waste (uranium, mercury, antimony, heavy metals) and dumps of old pesticides left after the collapse of the Soviet Union. These facilities represent a current and long-term environmental hazard near densely populated areas and beyond (See Figure 12).

Dozens of the small rivers that originate in the Kyrgyz mountains and flow into the Ferghana Valley are subject



yield significant benefits - a reduction in total water use, deterioration. As part of climate change adaptation actions, the improvement of crop conditions and a more democratic Tajikistan decided to modernize the hydropower station distribution among users, all of which improve resiliency to and dam and reduce siltation, thus making the reservoir climate change and reduce the potential for conflict (Dukmore effective for the country and the region. hovny et al., 2008; Dukhovny, 2010).

The Ferghana Valley, a complex of socioeconomic and en-The Kayrakum dam and reservoir, built more than 50 years vironmental issues, is not the only hotspot in the context ago on the Syr Darya River in Tajikistan's part of the Ferof climate and security with high population density. Other ghana Valley, helps downstream regions by mitigating flood similar areas are large irrigated oases, highly dependent risks and providing water for irrigation. Over time, siltation on river water (with outside water sources), mainly along has rendered the reservoir less efficient, and increases in the Amu Darya and Syr Darya Rivers, as well as piedmont glacial melt water have made the dam more vulnerable to metropolitan areas.

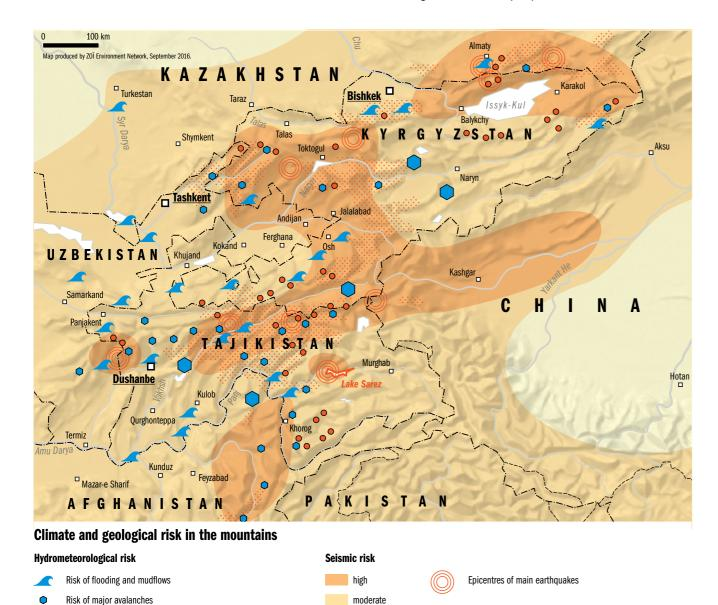
5	Sokh (Uzbekistan)
_	

to destructive floods and flash flooding. Water diversions designed to serve the needs of a growing population may compete with other interests, and local disputes over water use are commonly reported (ENVSEC, 2005). Fortunately, the flows of small rivers draining into the valley are generally stable or growing.20 Joint efforts to manage the small cross-border river basins in the Ferghana Valley are gaining momentum and building awareness and confidence among water managers, politicians and users through information exchange and public meetings. These efforts have not yet become river basin commissions officially sanctioned by government, but they are moving in that direction. Pilot projects in the valley have already demonstrated the high potential for Integrated Water Resources Management to

²⁰ Second National Communication of Uzbekistan

Examples of vulnerable oases along the Amu Darva are its delta, shared by Uzbekistan and Turkmenistan, and the Kashkadarya oasis, which lies within Uzbekistan, but is heavily dependent on water from the Amu Darva on the territory of Turkmenistan. Agricultural land in these oases is threatened by erosion, low water and crop failures. Through co-ordination and agreements on water supply and high-level state support, Uzbekistan and Turkmenistan have minimized the impact of climatic risks, social tension and tensions between the two countries.

Most of the major cities of Central Asia are located near or below mountains, a proximity that confers security with respect to the availability of water resources. On the other hand, being downstream has its risks (Figure 13). Melting glaciers create unpredictable circumstances, in particular, the formation of glacial lakes and the possibility of glacial lake outburst floods resulting in mudslides and damage to critical infrastructure. Earthquakes represent a larger threat, and in combination with other risks could be catastrophic. The influx of people from rural to urban areas is increasing the number of people at risk.



Extreme snow and harsh winter impacts on local communities

Glacial lakes and lake outburst flood risk areas

0

Sources: Global Seismic Hazard Assessment Program (www.seismo.ethz.ch/static/GSHAP); National Geophysical Data Center / World Data Service (NGDC/WDS) Significant Earthquake Database, Boulder, Colorado, United States (www.ngdc.noaa.gov/nndc/struts/ form?t=101650&s=1&d=1); Global Risk Data Platform, UNEP/GRID-Geneva (http://preview.grid.unep.ch)

low

Landslide risk

Figure 13: Climate and geological risk in the mountains

Overall, however, short-term and long-term threats in the Asia are estimated as high. Uzbekistan with the shortest context of climate change and security of the Ferghana Valand perhaps the most secure border with Afghanistan is not ley, its enclaves and border zones are estimated as higher considering the border area a security hotspot. than in the other denselv populated areas, given past clashes, a high density of population, competition for resources 6.1.3. High mountain areas and other factors for tensions. In other densely populated oases and metropolitan areas threats in terms of climate and Interstate disagreements on water distribution in Central security are less visible and identified, but they are still there. Asia are largely associated with how water is used in up-

6.1.2. Remote areas on the Afghan border

The national consultations on climate change and security, the national communication to the UNFCCC, international analytics and news sources all identify Central Asia southern remote areas, notably the Tajik-Afghan and the Turkmen-Afghan border areas, as security hotspots and environmental hotspots in light of extreme weather events and climate change.

Even if there is no direct connection between these two factors (remote areas and climate change issues), they can overlap aggravating existing difficulties. Monitoring and forecasting of water flows for the largest river in Central Asia, the Panj/Amu Darya, which is shared with Afghanistan, has not been conducted for many years because of persistent security threats along the border. The same applies to crop pests and disease vectors.

When this assessment was started in 2013-2014 the main hotspot was identified as the Tajik-Afghan border area, but the sudden deterioration in security along the Turkmen-Afghan border in 2015 changed the perception of regional threats in the southern remote area of Central Asia. During the regional consultations on climate and security, the participants made a proposal to add other southern regions of Central Asia, especially Turkmenistan, to the list of hotspots.

As the latest analyses of the dynamics and forecasts of climate change and underlying factors in the southern part of Central Asia and adjacent regions of South Asia suggested, climate change and extreme weather events in the area could lead to water shortages, widespread droughts, dust storms, insect infestations, heatwaves, and malaria and other disease outbreaks that could worsen morbidity and mortality rates. Together these effects may aggravate the already precarious situation of food security, and lead

to migrations. Adaptation capacities in these areas are lim-Mountain pastures are a potential point of conflict over limited by the inadequate educations and lack of alternative ited resources, and climate change and extreme weather sources of income for many people. - particularly in the form of droughts, heavy winter snow cover and other extremes - may exacerbate the problem. With scarcity of arable land in the mountains, there is tilling Instability and security risks posed by Afghanistan include drug trafficking, a danger that extends far beyond the borof slopes, which are highly susceptible to erosion, and such der. The grim mixture of factors creates a climate and sepractices may affect food security for mountain communicurity hotspot since climate change can intensify already ties. Many mountain rivers are characterized by a high conexisting security risks. Short-term and long-term climate tent of suspended solids and sediments that have a negaand security threats for the southern regions of Central tive impact on the infrastructure - canals, pumping stations

stream areas where the flow is being formed at high elevations. In addition, higher poverty and isolation of the mountain communities, frequent and devastating natural disasters, and visible climate change effects contribute to increased vulnerability. The last attacks of extremists in this region occurred in alpine zones and corridors, and discontent and unrest in some mountainous regions have existed until the present day.

As evidenced by the retreating glaciers and snowpack and by the melting of permafrost, the complex high mountain environments are particularly sensitive to climate change. The warming climate is also disrupting precipitation patterns, and all these changes in the hydrologic cycle ultimately trickle down to the lowlands.

Mountains are experiencing more frequent natural disasters, with attendant risks to waste facilities and bacterial contamination in run-off. Projections for 2030 and beyond suggest a reduction in river flows and greater inter-annual fluctuations, which are likely to raise competition for water for energy and irrigation. Water shortages will endanger energy security of the mountainous countries and regions that rely on hydropower, and impact food security of downstream areas relying on irrigated agriculture.

Precipitation in the mountains is projected to increase. The mountain water flows are unchanged, and sometimes increased, but this dynamic is not all positive. Increased precipitation in the mountains in the form of snow and sudden changes in snowpack make it difficult for the nomads, raise the risk of avalanches and increase the cost of maintaining mountain roads. With such dynamics, there are more risks of flash flooding and floods associated with the rapid melting of snow and glaciers, as evidenced by the events of the hot summer of 2015, and large-scale disasters affecting most mountainous areas.

and hydropower stations. Due to poor sanitary conditions and natural sources of dangerous infections in the mountains, the outbreak of diseases and bacterial contamination of water can have serious health implications.

In Kyrgyzstan, most of the large mineral reserves are in the high mountains, as they are in Tajikistan, where the mining reserves are less developed and the resources are not as well known. Mining conflicts are constraining mining sector development in Kyrgyzstan. On the one hand, incidents related to glaciers melting and disruptions in other nature patterns in the mountains are sometimes perceived by the local population as negative impacts of mining activities. This adds fuel to the ongoing tensions. On the other hand, hazardous waste storage sites in the mountains affected by natural disasters and degradation due to permafrost, and their gradual deterioration can pose another environmental threat.

The Issyk-Kul region witnessed a number of violent protests related to the mining sector, and the government declared a temporary emergency rule in spring 2013. These protests have roots in social and governance issues, but environmental factors have become more prominent.

The potential for conflict is balanced by the potential of hydropower projects to improve energy security and climate resiliency for downstream areas while promoting economic development (ENVSEC, 2011). If these projects can also store water and release it in a timely fashion, taking into account the interests of all users, security is likely to improve on all fronts.

In view of the high vulnerability of mountainous regions to climate change, the significant damage from natural disasters threatening life, energy and industrial security, as well as the isolation and poverty of these communities, and social tensions and instability in the past, climate change threats to security are assessed as high.

6.1.4. Central Asia breadbasket

The grain-producing area in northern Kazakhstan, where grains and other crops are being grown, is identified in the country's national communication to UNFCCC as a climate change hotspot, which is confirmed by this assessment and the national and regional consultations. Agricultural land resources are particularly vulnerable to changes in precipitation patterns and disruptions in the water cycle, and to weather extremes. This is the breadbasket for both Kazakhstan, and all Central Asia. As the assessment revealed, however, in terms of security it is not a current national hotspot, as grain production is sufficient to meet the country's needs and export obligations. Climate change may lead to reduced crop yields, but not to the extent that would jeopardize security. No less important is that in this part of Central Asia, the potential social unrest, tensions and destabili-

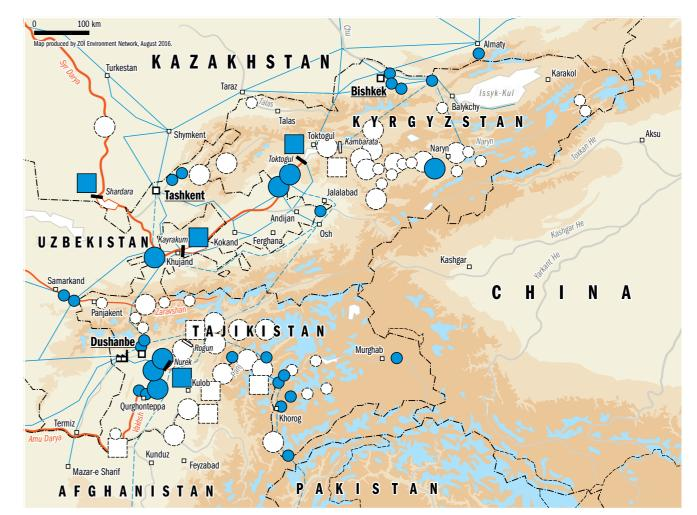
zation, including those provoked by climate change impacts and extreme weather conditions, are guite unlikely, thus in the context of security this is not a hotspot. The considerations, however, are not only national; local grain production affects the other countries of Central Asia and its neighbours, including Afghanistan. Soaring grain prices or crop deficits may undermine food security and stability and it has therefore been identified as a regional hotspot.

According to the Food and Agriculture Organization of the United Nations (2016), currently about 2 million ha of farmland in Kazakhstan employ sustainable agriculture practices. Sustainable agriculture helps reduce risks of soil erosion, increase organic carbon content and improve nutrients and moisture retention through soil protection practices such as zero tillage. Even in the conditions of the severe drought in 2012, some farmers practicing the zero tillage method in the Kostanai region of northern Kazakhstan reached yields twice the amount of past years. In addition to increased productivity, farmers significantly save on fuel, while wheat production is accompanied by lower emissions of greenhouse gases. Farmers in northern Kazakhstan are actively introducing the principles of sustainable agriculture, but in other Central Asia countries, the use of these practices remains limited. With low prices for irrigation water, farmers across the region have little incentive for the introduction of water and soil saving technologies, even in the face of growing climate risks.

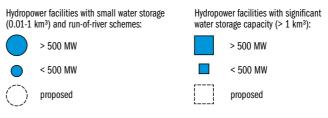
Transboundary water ecosystems

Water is, perhaps, Central Asia's most crucial natural resource, and plays the key role for agriculture, the energy sector and human life. In summer it is in high demand for agricultural oases, and in winter mountain countries often experience energy and fuel deficits in the coldest period when water for hydropower production is scarce. In line with population growth, energy and food demands have been growing. Finding the balance between hydropower generation and water supplies is proving difficult and has been politically sensitive over many years.

For Tajikistan and Uzbekistan, the completion of the planned Rogun dam and hydropower plant - a massive hydropower project in central Tajikistan located on the Vakhsh River, a major tributary of the Amu Darya - became a source of tensions and hot discussions (ENVSEC, 2011). The World Bank has facilitated an independent technical, socioeconomic, environmental and social impact assessment, and is acting as a neutral party in an effort to resolve the matter. Similar interstate tensions are centred on the Kambarata Cascade in the upper Syr Darya/Naryn River in Kyrgyzstan. As the demand for energy and food in the region continues to grow, tensions surrounding water may escalate (See Figure 14). Once again, climate change is likely to multiply the threat.



Hydropower developments in the mountains



Sources: CASA-1000 Project (http://casa-1000.org); Electric power sector of Tajikistan, Barki Tojik, 2011; Afghan Energy Information Center (http://afghaneic.org Figure 14: Hydropower developments in the mountains

Water quality is deteriorating due to organic and inorganic mate change of IFAS and the World Bank in the Aral Sea pollution from inadequate upstream sanitary conditions and basin. Other positive trends are the introduction of more because of run-off of contaminated water from farms, citautomated water monitoring stations in the region, the inies and production sites. The climate impacts - whether tensification of the exchange of data and the improvement intense rainfall washing off sewage and hazardous waste of forecasting systems. Nevertheless, there are no major in the mountains, or low water reducing run-off and increasshifts in water co-operation to achieve an optimal balance ing salinity - negatively affect public health. for the use of water.

With better understanding of climate change impacts on regional water ecosystems, the donors and the states are changing their activities and incorporating climate content. Snow and glacier melt provide most of the flow of the Amu as evidenced by CAMP4ASB, a joint programme on cli-Darya River throughout its watershed basin in Tajikistan and

ŀ	Large dam: existing, proposed
\sim	Rivers subject to interstate tensions over hydropower projects and dam operation $% \left({{{\mathbf{x}}_{i}}} \right)$
	Transmission line
	Projected transmission line
	Glacier cover vulnerable to climate change impacts

6.1.5. The Amu Darya river basin

Afghanistan. As a result of global warming the glaciers are receding and seasonal glacial melt is likely to diminish over time.

Projections of future water availability in the large rivers. including Amu Darya, vary (Unger-Shayesteh et al., 2013 and PPCR, 2012b).²¹ Several projections indicate dwindling water resources and inter-annual water fluctuations. But the good news is that in the next two or three decades (or until 2030-2040), no significant water resource changes in the large rivers are anticipated (Bernauer and Siegfried, 2012). Projections for annual river flow for large rivers beyond 2050 depend on whether climate change follows a hot and dry path, a warm and wet path or something in between (PPCR, 2011a and 2011b). International research think tanks, national institutes and hydrometeorological services continue to investigate how climate change can impact water availability in this large river.

The demand side is difficult to predict in view of a number of factors, including Afghanistan's water extraction from the Amu Darya River; if demand increases, downstream users are likely to experience reduced flows.

Another consensus is that summer water flows will decrease with flow peaks shifting to earlier dates. In low-water years, the Amu Darva delta has as much water, if not more, from field drainage, as it receives naturally, adding to stress for ecosystems and human health. The situation will change for the better if water efficiency and management is boosted in the basin (Schluter et al., 2013).

The Amu Darya delta suffers most due to pressures on water ecosystems of the river (ENVSEC, 2011). Many lakes and wetlands along the Amu Darya delta have dried up or shrunk to a tiny fraction of their former size. Water in the delta is scarce and of poor quality because of high mineral content. In the severe droughts of 2000 and 2001, the Amu Darya delta provided an example of how to survive a crisis without resorting to violence through a combination of migration and tolerance.

In low-water years, the competition for water increases, exacerbating water distribution issues. Proper management of the resource could reduce this stress (ENVSEC, 2011).

Reaching a balance in hydropower, irrigation and water ecosystems of the Amu Darya is the determining factor in the development of good neighbourly relations among the countries. Climate risks for the basin remain high, but short-term climate change is unlikely to affect security threats. Longterm prospects and forecasts are uncertain, but anticipated reductions and seasonal changes in water flow create additional and significant stresses. Another factor of uncertainty and instability is Afghanistan's use of water and its future security situation. Climate change and security risks are medium in the midterm and uncertain in the long-term

6.1.6. The Syr Darya river basin

The Syr Darya River, with only about half the annual flow of the Amu Darva, is more regulated and more dependent on precipitation. While the Syr Darya basin has fewer glaciers and is more dependent on snow melt contributions than the Amu Darya, the projected increase in rainfall is likely to compensate for the expected water reductions (Savoskul and Smakhtin, 2013b). Long-term projections, however, suggest changes in monthly or seasonal hydrology. The environmental conditions in the smaller Svr Darva delta are better than in the Amu Darva delta.

In spite of the fact that all the Central Asia states are members of the ICWC, the decision-making process in low-water years and disputes over water use and distribution in the Syr Darya basin remain a problem. Hydropower and irrigation developments have dramatically altered the seasonal flow of the Syr Darya, and downstream communities sometimes receive too much water in winter and less than needed in summer. The largest upstream facility is the Kyrayz Toktogul hydropower dam and reservoir operation on the Naryn River, a principal tributary of the Syr Darya, which as part of the Naryn-Syr Darya Cascade, enables multi-annual regulation of the highly variable river runoff. Even in the water-rich country of Kyrgyzstan, low water levels in the rivers recently have caused a power production reduction, and affected all downstream installations.

One project – the Shardara dam and reservoir on a Kazakh portion of the river - resulted in the unintentional creation of the Aydar-Arnasay lakes in Uzbekistan. Kazakhstan built the dam in 1966 for hydropower and irrigation, and in the record high water year of 1969 overflows from the reservoir found a natural depression and started the formation of the lakes. These lakes now cover 4 000 km² making them the largest artificial lakes in the region (FAO, 2004). Over the years Uzbekistan has come to regard the lakes as fortuitous compensation for the loss of the Aral Sea. In the late 1980s and the 1990s, half of the country's annual fish catch has come from these lakes, and Uzbekistan wants to preserve them.

Kazakhstan regulates the reservoir levels for its own purposes and not necessarily to maintain the lakes. The country is interested in improving water security and flood protection for its downstream communities in the Kyzylorda Province. For this purpose in 2011 Kazakhstan built the Koksaray dam 160 km downstream of Shardara. The climate change effects are likely to increase the medium-term flow of the Syr Darya, so the lakes may hold their current levels or even grow, but the long-term effects are uncertain and national priorities may change as well. The future of the lakes is an international issue, and their long-term stability would benefit from efforts among the countries to find a coordinated approach.

21 See also: Second National Communication of Uzbekistan, Second and Third National Communications of Taiikistan, and Third National Statement of Turkmenistan

In the industrially developed piedmont areas of the basin. fan in Uzbekistan and providing water to the ancient cities mainly within the Ferghana Valley, hazardous waste sites of Samarkand and Bukhara and irrigation for 0.5 million ha. contain obsolete pesticides and uranium and mercury The Zarafshan basin is home to 6 million people, but has no waste. These sites are subject to erosion and natural disasriver commission or other form of water co-operation. ters, and any releases of these hazardous substances may enter the river system, and may entail cross-border impacts. One important source of the Zarafshan River is the Zeravs-

As with the Amu Darya, the future arrangements related to hydropower, water security and irrigation will affect the an intense melting period between 1991 and 2009. Overall countries' relations. In the Syr Darya, the management of river flow has not changed significantly, but a sign towards water flows and allocations may exacerbate the impacts more water in spring and less in summer has been noticed. of too much or too little water of the main populated areas nearby, but proper management may compensate for On the Uzbek stretch of the Zarafshan, water demand is river flow changes caused by global warming. Currently, high and available water is fully used and drainage water is 25 million people are residing in this area and their number recycled. In terms of climate risk for agriculture until 2050. will continue to grow. For some countries, too little water the Samarkand region of Uzbekistan – the main area of the implies energy insecurity, and for others it implies food indensely populated Zarafshan basin – is of most concern.²² security. Too much water threatens personal and livelihood security for those living in flood plains. In Tajikistan the river flows naturally in the mountains with

little water abstraction or infrastructure. Uzbekistan is satis-The current climate risks for the basin are medium and fied with the status quo, but population growth and climate high, and include a range of threats - from human security change loom as significant factors in the future of the river. in light of downstream flooding to industrial security endan-In Tajikistan, the indigenous cultures that survive in moungered by erosion risks and run-off of waste in midstream tain communities, particularly in Kukhistoni Matcha and and upstream regions. Medium-term outlooks of climate Yagnob, could be more vulnerable to climate change than change are unlikely to aggravate existing problems and other groups living in the river basin. With a high degree of tensions. The long-term prospects are uncertain. isolation and little knowledge or access to adaptation, these cultural islands may not be able to respond effectively. The 6.1.7. The Zarafshan river basin southern slopes of the Turkestan range and the northern slopes of the Zarafshan range in Tajikistan are vulnerable The Zarafshan River rises in the mountains of Tajikistan and to natural disasters and climate change. Figure 15 shows flows through narrow canyons before forming a large alluvial the distribution of activities and pressures in the basin.



²² UNDP, 2015 climate risk profile of Uzbekistan

han glacier. Between 1927 and 2009, the Zeravshan glacier retreated by 2.5 km. Almost half of that loss occurred during

Security implications of climate change in this basin include interstate tensions and community disruptions related to perceived or actual changes in the water regime of the river. Both Tajikistan and Uzbekistan stand to benefit from a cooperative effort to share climate and water data. A system for forecasting seasonal and long-term flows would improve the ability to anticipate floods and to plan for irrigation. Sharing risk information related to climate change and natural disasters would enhance preparedness in both countries, and reduce the potential for rising tensions (ENVSEC, 2011).

Security and inter-State tension concerns due to climate change in the Zarafshan basin are assessed as medium, but present day climate risks both for mountains and mountain dwellers and for densely populated valleys remain high. Climate change and security risks are uncertain in the long-term.

6.1.8. The Ili River and Balkhash Lake

The largest lake in Central Asia, Lake Balkhash, lies in southeastern Kazakhstan. About 80 per cent of its water comes from the Ili River, which originates in China. The depletion of the area's saxaul forests and the overgrazing of winter pastures over the last two decades have increased pressure on the environment surrounding the lake. In the Chinese part of the lli basin, the developments are less well known, but rapid economic growth there is associated with increasing water use, and clear evidence shows a total increase in irrigated lands of 1 000-1 500 km² over the last two decades of the past century (Christiansen and Schöner, 2004).

The IIi-Balkhash basin has a fifth of the country's population (over 3 million people), the largest city, Almaty, and critical production and energy sites of south-eastern Kazakhstan.

The Kapchagai reservoir, built along the middle reaches of the Ili River in 1966, provides hydroelectric power generation and water supply for irrigation. The increased water use for irrigation decreased flows into the lake, and added environmental stress to the Ili delta and the lake ecosystem, but fortunately, Lake Balkhash avoided the development of the kind of large-scale irrigation projects that led to the Aral catastrophe, and irrigated agriculture has even declined in the area.

Further industrial development, in both the Chinese and the Kazakh parts of the Ili basin, in combination with climate change impacts may affect water quality, water use and availability in the region. The city of Balkhash has a copper smelter that has been in operation for many years, and as more deposits are discovered, more large industrial installations may come to the area. The development of a coal-fired or nuclear power station on the shores of Lake Balkhash is another possibility. Such a major, long-term investment will need to consider the effects of climate change on water resources as the cooling of coal-fired and nuclear stations requires significant amounts of water, and any resulting decrease in river flow or lake levels may make the Ili River and Balkhash Lake more vulnerable to climate change.

Currently, climate change is having mixed effects on the lake and the rivers draining into it (Figure 16). Glaciers in the basin have lost approximately 40 per cent of their former area and volume since the 1950s, and expert assessments indicate that glaciers will nearly disappear in this basin by the 2080s if not earlier. Moreover, business development projects in the Chinese part of the basin can ieopardize the IIi water flow and quality.

So far the melting of glaciers together with an increase in precipitation contributed to an increase in river flow, but produced no significant change in the lake hydrology - its levels have been fluctuating around 342-meter mark over the last 10 years. Meanwhile, higher temperatures have increased evaporation from the lake. A series of dry years could have a dramatic effect on water resources in the basin because the glaciers will no longer be large enough to compensate for diminished precipitation. Current bilateral relations between Kazakhstan and China are friendly and the countries have signed the bilateral co-operation agreements on environment and disasters affecting transboundary rivers.

Climatechangerisksassociated with environmental, industrial and energy concerns and interstate relations in the Balkhash-Ili basin are assessed as moderate, but if industrial and energy development and water use in this basin become too intense, climate change may become a more prominent factor with security and sustainability implications. Climate change and security risks are uncertain in the long-term.

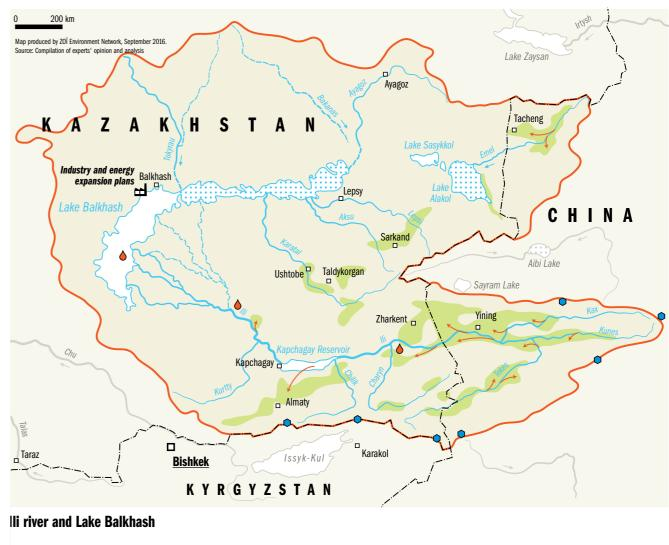




Figure 16: Ili River and Lake Balkhash

Melting glaciers due to climate change effects

6.1.9. The Chu and Talas river basin

The Chu (Shu, in Kazakhstan) and Talas Rivers, now physically separated but sharing a common hydrological past, originate in the Kyrgyz mountains and terminate in the Moyungum desert of Kazakhstan, and are used by both countries (See Figure 17). In Kazakhstan, they are a part of the common, Shu-Talas water basin. With several major dams and other water management facilities located in Kyrgyzstan, and with Kazakhstan dependent on the proper functioning of those facilities, the situation

requires both technical and managerial co-operation. In the 1990s, loosely applied Soviet principles guided water management in the Chu-Talas basin. In 2006, the two countries with support of OSCE. UNECE and the United Nations Economic and Social Commission for Asia and the Pacific established a joint commission for the operation of the water management infrastructure. With experience, the commission has improved co-operation and efficiency, and has collaborated with international organizations to consider climate change and water management issues in the basin (UNECE, 2014).

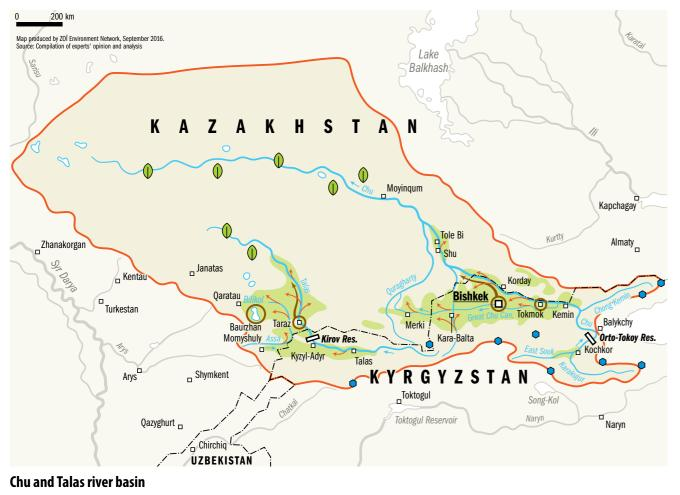




Figure 17: Chu and Talas river basin

Currently, the water in the basin is fully allocated, but recent work shows that efficiency can improve by 25 per cent and

more - a major potential for savings that may become in-While rich in oil and gas resources, the Caspian Sea is creasingly important in light of the projections that climate vulnerable to climate change and water level fluctuations. change in the mountains will affect downstream conditions. especially in the north where the sea is shallow and in the near-sea lowlands. Disruptions in precipitation patterns According to current estimates, an increase in river flow (as and rising temperatures can alter the water regime and ice a result of glaciers melting and an increase in precipitation) cover, change the conditions for oil and gas exploration and will likely reach a peak by 2030, after which glacier resourcextraction and affect marine biodiversity. The population of es will be exhausted, and flow will decline (UNECE, 2014). Caspian seals declined by 90 per cent over the twentieth In peak water season of 2016, the water levels were so century due primarily to unsustainable hunting practices high that some important elements of infrastructure were (ENVSEC, 2008), and now the seals are threatened by cliaffected in both rivers and countries. mate change and industrial pollution, among other forces.

In the Chu River basin, water resources are expected to be In the Central Asia countries that border the Caspian – Kasufficient for the population's needs until 2030, but populazakhstan and Turkmenistan - the population density near tion growth and economic development are likely to result the sea is low. The marginal desert environment and the in a water deficit after 2030. In the Talas basin, however, region's substantial capital investments in oil and gas make economic development is intense and water resources for a stark contrast between rich and poor, reflecting in relare almost fully used, thus the situation is potentially more ative income of workers, residents and foreigners. These factors have developed into labour conflicts that escalated stressful. The area has already seen vigorous protests against new mining projects that may damage water reinto violence in the past. sources. This timeline provides ample opportunity to develop effective responses in both basins. The sea level rise experienced by countries with ocean

The countries, with international assistance, have recently taken a common approach to climate scenarios and development of the adaptation strategy as part of the Strategic Action Plan and the transboundary diagnostic analysis. The recent decision (30 November 2016, Bishkek) to establish climate change working group under the Chu-Talas Water Commission is a promising step to plan and implement climate adaptation actions jointly and overcome a degree of scepticism and divergence of opinion on climate change impacts. The joint Commission and the basin approach to water resources planning in each country provides a good basis for the solution of regional problems, rather than national concerns, including those in connection with climate change risks relevant for both countries of the river basin.

The near-term climate change and security risks associated with the Chu/Shu-Talas basin are low, and the longerterm risks are medium. If the planned climate adaptation measures and global climate actions would be fully implemented, the risk levels in the basin would go down.

6.1.10. The Caspian Sea and coastline

coastlines is different from the fluctuations of the Caspian. The communities and economies on the Caspian have grown accustomed to rises and drops attributable to climate conditions. In the view of development of industrial, tourist and residential infrastructure along the coastline, future sea level fluctuations and storm surges will continue to pose risks to coastal areas (ROSHYDROMET, 2005 and 2008), but long-term projections are highly uncertain. The current sea level is 2 metres higher than levels 30 years ago, but over the last 5-7 years it has dropped by 30-60 cm, depending on location (CASPCOM, 2012), and a further drop is possible due to reduction in the Volga River water input (NEACC, 2012 and 2015).

More new infrastructure is vulnerable to storm surges, and local authorities and industry operators must plan for sea level fluctuations (ROSHYDROMET, 2008). Previous attempts to regulate water levels (as at the large Kara-Bogaz-Gol Bay) have been unsuccessful. See Figure 18 for details.

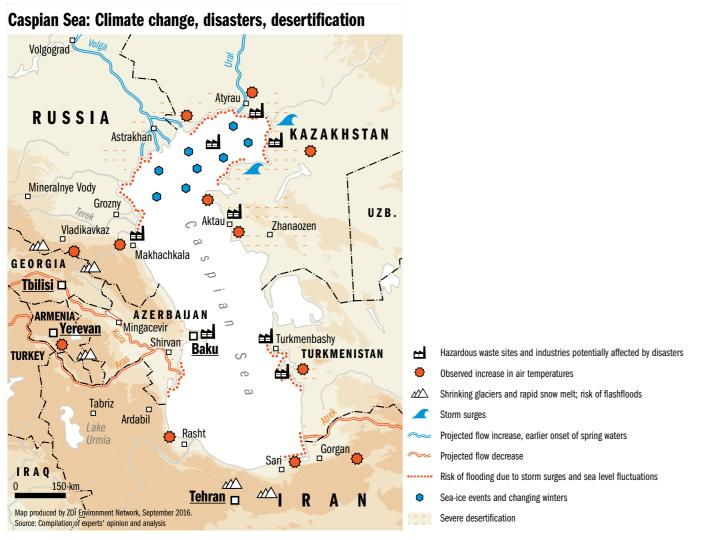


Figure 18: Caspian Sea: climate change, disasters, desertification

Depending on whether the Caspian is legally defined as a sea or a lake, the international borders linked to the coastline may move with the fluctuations in sea level. A more reliable definition of marine borders would lessen the opportunity for border disputes (ENVSEC, 2008). Among potentially disputable reserves are some offshore oil fields between Azerbaijan and Turkmenistan, though the countries have managed to maintain good co-operation.

In the Central Asia part of the Caspian, climate change concerns centre on personal safety and oil and gas infrastructure. Security risks are assessed as low to medium in the near-term and midterm. Climate change and security risks are uncertain in the long-term due to lack of reliable models and knowledge of the Caspian Sea level fluctuations in response to global climate change.

6.1.11. The Aral Sea and coastline

Over the last 50 years, Central Asia has witnessed the unfolding of an ecological tragedy of epic proportions - the Aral Sea, once the fourth largest lake in the world has shrunk to a sliver of its former size. Starting in the 1960s, the Soviet government diverted waters from the Amu Darva and Syr Darva Rivers for large-scale land reclamation. Environmental degradation continues to this day with ongoing desertification. Winds carry salt and agricultural chemicals with sand and dust from the exposed seabed to areas as far away as 150-300 km. The Aral Sea is likely to continue to lose water due to higher temperatures and to low run-off reaching the sea, and human interference with water resources remains a much more significant factor than climate variability and change.

The contemporary Aral Sea is commonly divided into northrates of warming and drying in the region are greater than ern and southern parts. The northern sea is fed by the Syr in the surrounding area.²³ Future climate change effects Darya, while the southern sea is fed by the larger Amu on the sea are of little concern, since human activities are Darva. Salinity levels in the southern sea are too high to likely to be more prominent than climate change. Similarly, support life, but water resources management in the north climate-related security threats for the sea and its coastline has raised water levels and reduced salinity to levels suitare not currently a concern. The coastline remains suscepable for fisheries, thanks to a dam built by the Kazakh Govtible, however, to extreme weather conditions, especially in ernment with international support. Efforts to construct and relation to salty-dust storms, drought and extreme tempermaintain small dams and plantations to maintain numeratures, and the area continues to suffer from frequent water ous lakes and riverside ecosystems in the Amu Darva delta shortages and poor water quality. So far, these factors have were less successful due to the much larger area and the not resulted in tensions. highly variable river flow, among other reasons.

In a positive twist, areas exposed by the receding sea are open to oil and natural gas exploration - which have begun recently in the southern part of the Aral and shows promise for significant reserves and new economic development of the region. Plans are in place to make the new gas fields operational and build new gas capacities in the near future. The development of these resources is expected to provide gas for the Amu Darya delta region and for export, and to improve economic and energy security.

Like all large water bodies, the Aral Sea once acted as a climate regulator, moderating the summer heat and the winter cold. Now the sea is at the mercy of the climate, and the

6.2. National overviews of climate and security issues

None of the domestic climate change and security issues facing the individual countries of Central Asia rises to the level of a hotspot as defined in this assessment, but each country has concerns that warrant ongoing attention. The following sections provide brief descriptions of the countries' circumstances with respect to incipient or potential climate change effects on security.

While there are no obvious links between climate change and security for the Aral Sea, it continues to play a symbolic role, uniting the countries in addressing regional issues of environment protection and climate change. CAMP4ASB is one example of the current collective effort.

Climate change threats to the ecosystem of the Aral Sea and its coastline are not high, but the population and economy of the Aral Sea region are at high climate risk, especially in low water years. Nevertheless, destabilization or social unrest has not been witnessed even in low-water years. Climate change and security risks are medium in the short-term and uncertain in the long-term.

6.2.1. Kazakhstan

Kazakhstan, the largest country in Central Asia, consists mostly of vast deserts, grasslands and mountains (Figure 19). With borders on the Caspian and Aral Seas, Kazakhstan reaps the benefits of fisheries and oil and gas resources. Most of the country's rivers originate outside of Kazakhstan, and some pass through Kazakhstan and flow on to other countries.



Figure 19: Climate change and security concerns in Kazakhstan

Heatwaves and low precipitation have dried soils and contributed to crop failures and forest fires in northern areas. Changing land use practices are restoring soil cover and increasing the capacity for carbon storage and as a result grain yields have increased. Extreme weather events resulting from climate change have produced dramatic swings from record high to record low agricultural production. Northern and eastern provinces of Kazakhstan are considered most vulnerable to climate change impacts. The size of the country, variations in trends, scenarios and climate change effects call for a diversified national approach and flexible strategies to the development of climate change policy.

The national consultations on climate change and security in Kazakhstan included discussions of the need for such administrative enhancements in insurance and agrometeorological services, better inter-agency co-ordination on climate risks, assignment of a state body responsible for adaptation, and increasing the role of the state in social

support. The consultations also identified the need for more reliable climate projections and weather forecasts and for better land use practices and the improvement of crops.

Regional hotspots with relevance for Kazakhstan, apart from northern grain producing areas, include high mountain ecosystems, densely populated piedmont areas, the Aral Sea and coastline, the Caspian Sea and coastline, the Syr Darya River, the Balkhash Lake and the Ili River, and the Shu and Talas Rivers.

6.2.2. Kyrgyzstan

Kyrgyzstan has been democratically developing modern lifestyles while retaining traditional practices based on natural grazing and farming. Climate change and variability are beginning to affect grazing lands and practices. Rising temperatures are also affecting the country's important mining sector as melting glaciers and permafrost complicate already challenging mining and tailing safety conditions (Bogdetsky et al. and 2012; Torgoev, 2013). Most of the Moreover, conflicts around the mining sector are complicurrent mining in Kyrgyzstan occurs at elevations above 2 cated by further development, without climate risks. 500-3 000 m, a trend that is expected to continue.

Intense rainfall and snowfall, floods and landslides caused Climate change may alter bioclimatic zones in the mounby glacial lake outburst floods, water scarcity and heatwaves tains and affect the state and distribution of pastures and and cold waves may all affect security of the population, forests. Extreme weather events often affect the productivagriculture sites, the energy sector and transport infrastrucity of grazing and the walnut-fruit forests and plantations. ture. Climate change in Kyrgyzstan may create conditions The mining sector, an engine of the entire economy and a for the spread of dangerous diseases and affect the natural major taxpayer, is influenced by climate change, and disgenesis of plague in the mountains. See Figure 20. ruptions in mining may affect the macroeconomic situation.



Main area of animal husbandry: loss in pasture productivity and availability, climate risks and epizootic outbreaks. Energy insecurity, high energy prices and low ability to pay High natural hazard area. Mining waste legacies threatening downstream communities. Weak social support, Likelihood

Predicted change in annual river flow

of unrest and tensions.

- Projected increase of river flow till 2030 2050 lowed by overall decrease and seasonal change
- no change / no information
- Figure 20: Climate change and security concerns in Kyrgyzstan

Mining activities at high elevations: engineering challenges, growing environmental risks and mine-related tensions.

Areas above 3 000 metres

Issvk-Kul Lake region. Inadequate wastewater systems, depleted fish stocks and illegal fishing. Melting glaciers, fluctuations in lake level. Mining waste mismanagement.

Kyrgyzstan's climate risk profile (CAMP Alatoo and UNDP. 2013b) and the national consultations on climate and security both identify the three southern provinces - Jalalabad, Osh and Batken – as most exposed and vulnerable to the impacts of climate change on livelihoods. Floods and extreme snow events are prominent among the area's natural hazards. The Batken Province is considered the most problematic, since in addition to high climate risks and high poverty, the area hosts several enclaves and diverse ethnic communities, and features undefined borders. Local natural resource conflicts are frequently reported here. These areas are included in the regional hotspots under the densely populated piedmont areas (as a part of the Ferghana Valley and its enclaves).

The ecological pearl, and a tourist mecca of Kyrgyzstan - Lake Issyk-Kul - is already experiencing the combination of anthropogenic pressure due to intense tourism development and coastline construction and the collapse of fisheries due to overfishing in the past. Since there are no outflows, glaciers melting are leading to increases in water levels causing higher tensions over land use nearby. As tourists tend to travel to safe and guiet destinations, instability reports from the region are constraining economic development. The participants of the national consultations on climate and security in Kyrgyzstan identified Lake Issyk-Kul among the country's priorities. Regional hotspots with relevance for the country include mountainous and densely populated areas, and the Syr Darya, Chu and Talas Rivers.

The Kyrgyz national consultations identified a number of constraints that the country is encountering when dealing with climate change threats: political and other instability. low public awareness and administrative capacity, insufficient financial resources and lack of monitoring and assessment tools.

6.2.3. Tajikistan

The mountains of Tajikistan are greater in number, elevation and density than those in any other country of Central Asia, and provide most of freshwater in the Aral Sea basin. Extreme precipitation and heatwaves are the cause of destructive flash flooding and floods in the mountains and droughts in the densely populated southern and northern parts of the country.²⁴ In Tajikistan, nearly 75 per cent of the rural population relies on rain-fed and irrigated agriculture. The mountain terrain often precludes irrigation, and cropproducing slopes are prone to extensive erosion. Figure 21

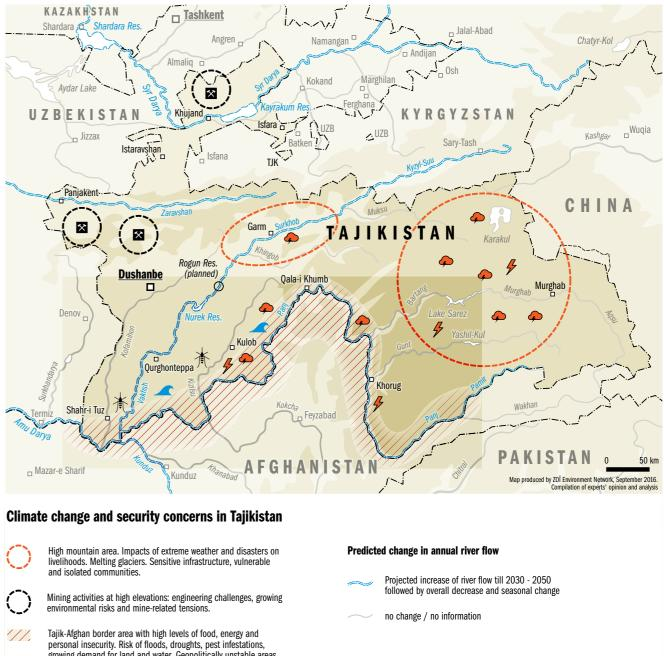
provides an overview of climate change and security concerns in the country.

The mountain communities in central Taiikistan suffer from a multitude of climatic and geological hazards. The Murgab District in the eastern part of Gorno-Badakhshan Autonomous Region, in the Pamir Mountains bordering China, is a remote and sparsely populated high mountain desert area mainly populated by Kyrgyz-and-Tajik speaking nomads living in very difficult economic and climate conditions and subject to numerous environmental stresses and climate change impacts on ecosystems, including permafrost melting. Other areas of the autonomous region are also vulnerable to environmental and climatic stress. Lowland deserts of the south of Tajikistan with irrigated oases suffer most from droughts and heatwaves, and the proximity of troubled Afghanistan creates additional security risks.

As a landlocked mountain country with limited fossil fuel reserves, Tajikistan faces a great energy challenge and the highest prices for fossil fuels in the region. High energy prices inevitably affect the cost of food, the cost of living and the cost of doing business. To enhance energy security, the country has increased coal production and intensified coal consumption by industry, the energy sector and households. Coal is the least desirable energy source in terms of mitigating the impacts of climate change, but an energy deficit is a worse alternative in the national view. On the other hand, fuel deficits and high prices have triggered a shift from gasoline to liquefied petroleum gas in more than half of the country's cars, a more climate-friendly alternative that helps reduce greenhouse gas emissions.

Tajikistan's national climate change and security consultations emphasized the importance of the participation of local stakeholders and the use of traditional knowledge in the development of adaptation strategies. The participants discussed the need to improve inter-agency co-operation and to strengthen the legal and regulatory framework for adaptation in order to prevent climate change and security risks, and called for effective communications and raising public awareness.

Regional hotspots with relevance for Tajikistan include high-elevation and densely populated piedmont areas and oases, the Tajik-Afghan border regions (the longest stretch of over 1 500 km) and the Amu Darya, Syr Darya and Zarafshan Rivers



growing demand for land and water. Geopolitically unstable areas.

Figure 21: Climate change and security concerns in Tajikistan

6.2.4. Turkmenistan

Turkmenistan, in contrast to its Central Asia neighbours, relies heavily on natural gas production and exports, and it follows a challenging national policy of providing its citizens an affordable, reliable water supply despite being a desert country. To its great credit, Turkmenistan has experienced no violence either domestically or with neighbours.

As the southernmost country in Central Asia, Turkmenistan is the hottest and driest, with summer temperatures Turkmenistan adheres to the principles of neutrality, recsoaring to +50°C at Repetek and rainfall ranging from 75 ognized in United Nations resolutions, and conducts a to 380 mm in different parts of the country.²⁵ Many sectors

peaceful foreign policy for security and sustainable development. Refusal to participate in international military political alliances allowed the country to avoid being drawn into any form of military confrontation in the region, including in neighbouring Afghanistan. No conflicts over natural resources or social unrest following extreme weather events have been reported in the country.

²⁵ Second and Third National Communications of Turkmenistan

²⁴ Second and Third National Communications of Tajikistan

and communities are well adapted to the harsh desert climate, and the knowledge of how to cope with water deficits makes the country more capable of managing the desertification problems and climate threats. But dangerous climate variability does affect Turkmenistan: a severe regional drought in 2000-2001 and a cold spell in winter 2008 are recent examples.

Most of Turkmenistan's water for urban areas and large-scale irrigation schemes comes from upstream states, and any reduction in water will make the country highly vulnerable. The country's second national communication and its national strategy on climate change adaptation identify a secure water supply for agricultural and other purposes as the top priority.

Apart from the Amu Darya River, southern areas of Turkmenistan rely on a few small rivers that originate in Afghanistan or Iran. Even if upstream water use does not change, climate change projections for Central Asia southern areas, northern Afghanistan and Iran anticipate less precipitation and change in snow melting periods in the future. Moreover, small rivers are susceptible to sudden and destructive floods. The climate change effects on small rivers may result in less water and human security, but no research on this issue has been conducted yet. (See Figure 22 for an overview of climate change and security concerns in the country.)



The Turkmenistan national consultations on climate and The national consultations in 2014 focused on the regional security considered the implications of changes in prehotspots of interest to Turkmenistan – areas and provinces cipitation patterns and increases in temperatures on water adjoining the Caspian Sea coast, the Aral Sea and Amu resources and agriculture, including planting and harvest-Darya River. Following the security deterioration in Afghaniing periods and crop productivity. The participants also stan in 2015, especially along the Turkmen border, experts discussed transboundary water resources and the potenpaid attention to this area as a potential hotspot. tial conflict between water use for energy or agriculture, a conflict that may intensify. Climate-related health concerns 6.2.5. Uzbekistan included increased mortality due to heatwaves and cold spells, and increases in the spread of diseases. Uzbekistan is the most populous country in the region and

has the most diverse economy and largest security force. Turkmenistan has no national climate change and security It also has a diverse natural landscape with mountains and hotspot. The government provides significant support for glaciers, sandy and stony deserts and broad river valleys a strong social safety net, and the country has no unrest. with irrigated agriculture (Figure 23).





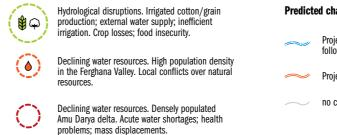


Figure 23: Climate change and security concerns in Uzbekistan

Predicted change in annual river flow

Projected increase of river flow till 2030 - 2050 followed by overall decrease and seasonal change

Projected decrease of river flow by 2030 - 2050

no change / no information

Geographically, Uzbekistan lies in the centre of Central Asia, and the Soviets located most regional institutions here. After independence these institutions adopted important national roles and remain well respected. Uzbekistan has supported efforts to save the Aral Sea. Working with donors, Uzbekistan has implemented water and land reforms that are in effect investments in climate change adaptation.Most of the crucial water resources in Uzbekistan come from the neighbouring mountain countries. Upstream economic developments have the potential to alter water regimes and water use patterns, and, if regional water management remains poorly coordinated, may affect water security and increase current tensions over water resources.

Uzbekistan was a major cotton producer in the Soviet era, but after independence the country converted significant parts of its cotton production area to grain and other food crops. This has improved food security to the extent that the country

now produces enough food for domestic consumption and exports its surplus. Uzbekistan's second national communication on climate change warns of the impacts of heatwaves, high temperatures and other weather extremes on agriculture. Both poor access to, and the degradation of, grazing lands increase the climate vulnerability of rural dwellers. The availability of insurance and low-interest loans would reduce drought risks and improve economic and food security.

Regional hotspots relevant to Uzbekistan include densely populated areas (especially the Ferghana and Zarafshan Valleys, the Amu Darya delta, and Kashkadarya Province), the Aral Sea coastline, and the Amu Darya, Syr Darya and Zarafshan Rivers.

The table below summarizes the hotspots in Central Asia.

Hotspot	Political, socioeconomic and environmental conditions and trends	Climate change hazard	Security implications	Security risk: 2030/ 2050-2100	Adaptive capacity
Regional/trans	boundary hotspots				
Densely populated areas	High population density, conflict history in the Ferghana Valley Mountain enclaves with restricted access Pockets of instability and periodic violence	Melting glaciers Glacial lake outburst floods Extreme events: hailstorms, frosts	Economic and livelihood insecurity, damage to infrastructure Food insecurity Water insecurity, including shortterm risks of conflict over water and land access and use Energy insecurity Land degradation, losses in biodiversity, cultural and natural heritage Social insecurity as well as ethnic relations and border tensions	High/High	Medium Improving resiliency through Integrated Water and Land Resources Management

Hotspot	Political, socioeconomic and environmental conditions and trends	Climate change hazard	Security implications	Security risk: 2030/ 2050-2100	Adaptive capacity
Regional/tran	sboundary hotspots				
Remote areas on the Afghan border	Heavy reliance on the agriculture sector for employment Labour migration Illegal trade, narco-trafficking Food, energy and personal insecurity Growing demand for irrigated land	Extreme events: floods and droughts Pest infestations	Social insecurity as well as border tensions, such as spill over of instability from Afghanistan Human health insecurity Land degradation, losses in biodiversity, cultural and natural heritage	High/High	Low Low education and skill levels Marginalized women
High mountain areas	Isolated communities with little external support Mining at high elevations, sensitive infrastructure	Extreme winter weather and droughts Glacial lake outburst floods, melting permafrost	Social insecurity Human health insecurity Economic and livelihood insecurity, damage to infrastructure, including mining conflicts Food insecurity Energy insecurity Land degradation, losses in biodiversity, cultural and natural heritage	Medium/high	Low to Medium Improved climate resiliency and reduced energy insecurity under consensus-based hydropower development, or added tensions under disputed development
Central Asia breadbasket	Stable economic region with strong agricultural sector Historical land degradation	Changes in precipitation patterns Extreme weather events	Water insecurity Food insecurity	Low/ uncertai n in the long term	High

Hotspot	Political, socioeconomic and environmental conditions and trends	Climate change hazard	Security implications	Security risk: 2030/ 2050-2100	Adaptive capacity
Regional/trans	sboundary hotspots				
The Amu Darya river basin	High dependency on irrigation and hydropower; plans for hydropower expansion upstream and water storage capacities downstream General environmental degradation in the Amu Darya delta Loss of biodiversity	Melting glaciers Likely increasing rainfall and heat- waves	 Human health insecurity Food insecurity Water insecurity in low-water years Livelihood insecurity in water scarce especially in the river delta Land degradation, losses in biodiversity, cultural and natural heritage Social insecurity and longer-term risks including conflict over irrigation vs. hydropower and growing water deficits and mismanagement 	Medium/ uncertain in the long term	Low to medium
The Syr Darya river basin	High dependency on irrigation and hydropower Risk from toxic and radioactive waste	Melting glaciers Increased rainfall	Human health insecurity, including from risk of disaster damage and erosion of hazardous waste storage sites Economic and livelihood insecurity, damage to infrastructure Food insecurity Water insecurity Land degradation losses in biodiversity, cultural and natural heritage	Medium/ uncertain in the long term	Low to medium Early warning and water information bulletin Control and rehabilitation of waste sites Balanced river regulation

Hotspot	Political, socioeconomic and environmental conditions and trends	Climate change hazard	Security implications	Security risk: 2030/ 2050-2100	Adaptive capacity
Regional/trans	boundary hotspots				<u> </u>
The Zarafshan river basin	Risk of upstream pollution from growing industrial activities and mining, and down stream pollution from agriculture Water resources totally allocated	Melting glaciers Flooding in the mountains	Livelihood insecurity in downstream areas due to upstream hydropower development Water insecurity, due to longer-term security risks associated with disruptions in the water cycle	Medium/ uncertain in the long term	Low in mountain communities High in downstream areas
The Ili River and Balkhash Lake	Rapid economic growth in the Chinese part of the basin Energy and industrial developments around the lake in Kazakhstan	Melting glaciers Increased temperatures	 Water insecurity: Potential water shortages Fluctuations in lake levels Potential longer- term challenges for transboundary water management 	Medium/ uncertain in the long term	Medium
The Chu and Talas river basins	Growing population and economic development Active agriculture, hydropower and mining sectors	Melting glaciers Flooding in the mountains, drought downstream	Water insecurity: • Water deficits projected for mid-century	Low/medium	Good co-operation between Kazakhstan and Kyrgyzstan with consideration of climate change impacts and strategies Existing river basic commission potential aid in averting conflicts
The Caspian Sea and coastline	Low population density in Kazakhstan and Turkmenistan, but high in Iran and Azerbaijan	Fluctuations in precipitation Storm surges and flooding	Economic and livelihood insecurity, including potential longer-term risks related to income and labour disparities and some damage to infrastructure Land degradation, losses in biodiversity, natural and cultural heritage	Medium/ uncertain in the long term	Medium

Hotspot	Political, socioeconomic and environmental conditions and trends	Climate change hazard	Security implications	Security risk: 2030/ 2050-2100	Adaptive capacity
Regional/trans	boundary hotspots				
The Aral Sea and coastline	Ongoing degradation and desertification	Increased temperatures and aridity	Human health insecurity Food insecurity Water insecurity Livelihood insecurity due to poor water quality Land degradation, losses in biodiversity, including loss of fisheries, natural and cultural heritage	Low-to- medium/ uncertain in the long term	Medium Inadequate in relation to the size of the catastrophe

The Central Asia hotspots with the highest climate and security risks are the remote areas on the Afghan border, the densely populated areas and the high mountain areas. Climate risks and climate change effects increase stresses on natural and socioeconomic systems, which are themselves characterized by higher risks for human, food and industrial security. They are more prone to rising tensions and conflicts.

Transboundary water ecosystems in Central Asia and the vast northern grain-producing regions of Kazakhstan can also be considered as hotspots in the context of climate change and security, though threats to stability are less apparent. At present, no Central Asia hotspot has critical or alarming concerns over climate change and security issues.

Low water supplies due to climate change impacts will continue to reduce energy security of the mountain areas and food insecurity in the plains and low-lying lands, but are not likely to lead to rising tensions. Drought, water shortages and crop failures can cause temporary migrations and deprive families of income and adequate diets, but, until now, these and other climatic factors have not materialized into social tension and shocks, thanks to active government and donor support, and the ancient traditions of mutual aid and family support.

Even if climate change effects in densely populated areas do not directly affect incomes and lifestyles, many people may be under additional stress, particularly in the areas of competition for access to natural resources coupled with energy insecurity, poverty and insufficient economic alternatives, and climate challenges exacerbate their situation. Climate change impacts in the sparsely populated mountainous areas, where major mines or hydropower plants are located, can also affect the countries' economies, especially with ongoing nearby tensions, both local and crossborder. Slow onset changes in the environment and mountain ecosystems challenge lifestyles and alter the identity of the mountain areas. It is hard to imagine the Altai, Pamir and Tien Shan without glaciers.

High mountains and densely populated areas will remain vulnerable in terms of climate change and security, but cli-

mate effects will be less important to security than geopolitical and socioeconomic forces. Raising living standards, reducing isolation of regions and enclaves, introducing advanced water technology and agriculture practices can enhance their security. Future extreme weather events may still lead to casualties and damage to critical infrastructure, but forecasts, early warning systems and regular monitoring, alongside engineering solutions and proper planning, can help significantly reduce or avoid these disasters.

Among shared climate concerns identified in the national communications to the UNFCCC, the Central Asia countries list drought, heat stress, and reduced productivity of crops and pastures with implications for food security. In the long term, the rate of climate change and the severity of their consequences, coupled with population dynamics and socioeconomic status and freedom of movement, will be among the main factors that determine peace and prosperity of the densely populated areas.

The high level of male labour migration of several countries adds social stress on the women and children left behind, and makes them highly vulnerable to shocks from crop failures, climate extremes and disasters.

Over the medium term (2030-2050), population growth and economic development are likely to increase demand for water and land resources in Central Asia. Climate and water projections show a sufficient supply for the next 10-15 years, but somewhere between 2030 and 2050 the region is expected to pass the peak of water availability in many medium and small rivers across the interior and southern areas. Long-term projections may be uncertain, but improvements in water and land management require technical solutions that have to be implemented sooner rather than later, especially as, regardless of climate change, they can reduce stress on the socioeconomic and natural systems. The importance of transboundary water ecosystems suggests that water basin commissions may be one of the tools for solving water issues.

The table below summarizes the climate change and security issues and recommendations by hotspot in the Central Asia region.

Table 2: Climate change and security issues and recommendations in the Central Asia Region

Hot

Reg

Den pop

are

spot Security implications and risks related to climate change	Recommendations	Target group
gional/transboundary hotsp	ots	
Insely pulated asEconomic and livelihood insecurity, damage to infrastructureFood insecurityWater insecurity, including short-term risks of conflict over 	 General Establish a participatory approach and dialogue for sharing vital natural resources (water, arable land and pastures), especially during extreme and adverse weather events Promote good neighbourly relations and introduce early warnings /preventive measures to reduce tensions over limited natural resources Conduct public awareness campaigns to ensure growing awareness on potential security implications induced by climate change Health Provide more education and employment opportunities for women and address the issues of children and mothers living in the conditions of higher temperatures, especially during heatwaves Introduce measures and a regime to mitigate impacts of high temperatures, drought, other extreme weather events with regard to human health and labour conditions with a focus on vulnerable groups Water management Improve accessibility to clean water and sanitation in combination with preventive measures to reduce epidemics and dangerous infections Improve the efficiency of resource use (water, arable land and pastures) with modern technology approaches in conjunction with traditional methods Introduce agriculture and water reforms to boost resilience and to address long-term climate change impacts Agriculture Introduce agriculture and water reforms to boost resilience and to address long-term climate change impacts Energy Increase the share of locally available energy sources through energy diversification to enhance energy security and increase the share of newable sources Infrastructure Rehabilitate tailings and waste sites and fortify other infrastructure that threatens downstream populated areas with potentially hazardous material Implement action plans and programmes to forecast natural disasters and to minimize their impacts, especially for critical infrastructure 	Governmental institutions, local authorities, environmental agencies Particularly, ministries of agriculture, energy, industry, infrastruc- ture, health care systems, hydrome- teorology, forest and water services International organizations and donors Non-governmental organizations, civil society

Hotspot	Security implications and risks related to climate change	Recommendations	Target group
Regional/tra	ansboundary hotspo	bts	
Remote areas on the Afghan border	Social insecurity as well border tensions, such as spill over of instability from Afghanistan Human health insecurity Land degradation, losses in biodiversity, cultural and natural heritage	 General Promote scientific, business and educational ties with neighbouring countries, including on the environment, energy, food security and climate change threats within the framework of multilateral and bilateral arrangements and the Economic Cooperation Organization Incorporate climate change into policies and measures to strengthen security on the Central Asia southern borders, including considerations of potential migration and destabilization in Afghanistan under climate impacts and uncontrollable environmental effects Exchange information on assessment of climate change impacts and risks regarding livelihoods with neighbouring countries Exchange information and experience and implement pilot projects with neighbouring countries on assessment of climate change impacts and risk reduction regarding livelihoods, preservation of agricultural biodiversity and monitoring of and responses to malaria, pests and dust storms 	Governmental institutions, local authorities, environmental agencies Particularly, ministries of agriculture, energy, industry, infrastruc- ture, health care systems, hydrome- teorology, forest and water services International organizations and donors
		 Forests Conduct afforestation and reforestation on the southern borders of Central Asia to improve microclimates, combat erosion, protect infrastructure and reduce dust storms Health Promote dialogue, exchange of information and mutual notification between Afghanistan and its southern Central Asia neighbours regarding the monitoring of and responses to malaria, pests and dust storms Develop and implement warning and response mechanisms to deal with natural disasters and extreme weather events, and develop co-operation in monitoring activities 	and donors Non-governmental organizations, civil society
High mountain areas	Social insecurity Human health insecurity Economic and livelihood insecurity, damage to infrastructure, including mining conflicts Food insecurity Energy insecurity Land degradation, losses in biodiversity, cultural and natural heritage	 General Support isolated high mountain communities Provide remote sensing in hard-to-reach areas Diversify income and food sources Develop and implement sustainable landscape plans for mountain areas based on forecasts and impacts of climate change Energy Diversify power generation and channels of energy imports and exports in order to reduce the risk of energy crises in extreme weather events (scarce water, cold waves and low water flow in large and small rivers, devastating flash flooding and floods) Infrastructure Incorporate climate change content into planning and maintenance of critical infrastructure (impact of melting permafrost and avalanches or landslides on communication routes, hazardous waste storage sites and mines) 	Governmental institutions, local authorities, environmental agencies Particularly, ministries of agriculture, energy, industry, infrastruc- ture, health care systems, hydrome- teorology, forest and water service International organizations and donors Non-governmental organizations, civil society

	Target group
e that use zero soil tilling extreme events	Governmental institutions, local authorities, environmental agencies Particularly, ministries of agriculture, hydro- meteorology, forest and water services Non-governmental organizations, civil society
I exchange of information in the prepa- sessments of climate change impacts, oproaches to adaptation and response omprehensive public awareness cam- y, adaptation measures and personal ions use practices for the reduction of dam- on climate change of the basin (including Afghanistan) in sessment and current and long-term International Fund for Saving the Aral vities in water management of the Amu	Governmental institutions, local authorities, environmental agencies Particularly, ministries of agriculture, energy, industry, infrastruc- ture, health care systems, hydrome- teorology, forest and water services International organizations and donors Non-governmental organizations, civil society

otspot	Security implications and risks related to climate change	Recommendations	Target group	Hotspot	Security implications and risks related to climate change	Recommendations
gional/tra	ansboundary hotspo	ots		Regional/tra	ansboundary hotspo	bts
The Syr Darya river basin	Human health insecurity, including from risk of disaster damage and erosion of hazardous waste storage sites Economic and livelihood insecurity, damage to infrastructure Food insecurity Water insecurity	 General Improve transboundary co-ordination mechanisms and ensure that obligations are met Support capacity-building and experience replication Facilitate the co-ordination and exchange of information with regard to projections, climate change assessments and seasonal forecasts, and develop common approaches to adaptation Develop a common understanding of climate change impacts and search for mutually acceptable solutions to the water-food-energy nexus dilemmas Develop and implement comprehensive public awareness campaigns on climate security, adaptation measures and personal responsibility and contributions Mitigate natural disaster effects Strengthen capacities at local level on adaptation to climate change and security risks including through experience replication 	environmental agencies Particularly, ministries of agriculture, energy, infrastructure, health care systems, hydro- meteorology, forest and water services International organizations and donors Non-governmental	The Ili River and Balkhash Lake	Water insecurity: • Potential water shortages • Fluctuations in lake levels • Potential longer- term challenges related to transboundary water management	 General Incorporate climate change into planning and use of water resources and economic development Support transboundary dialogue and co-operation on management of water resources and climate change adaptation
e afshan er basin	Land degradation, losses in biodiversity, natural and cultural heritage	 Water management Continue to improve early warning bulletins for the Syr Darya River Co-ordinate regulation of water regimes, and ensure that obligations are met Mitigate natural disaster effects Strengthen the role of the International Fund for Saving the Aral Sea with regards to its activities in water management of the Amu Darya River General Facilitate development of a common understanding of climate change impacts and search for shared approaches Water management 	organizations, civil society Governmental institutions, local authorities, environmental agencies	The Chu and Talas River basin	Water insecurity: • Water deficits projected for mid-century	 General Continue discussions on climate change impacts in the transboundary context and enhance co-operation on adaptation Evaluate investment costs for eco-friendly services and adaptation measures
	development Water insecurity, due to longer-term security risks associated with disruptions in the	 Increase water use efficiency in combination with traditional methods Implement renewable technologies Develop a system for forecasting seasonal and long-term flows Enhance sharing of information related to climate change and natural disasters 	-	The Caspian Sea and	Economic and livelihood insecurity,	 General Extend practices of climate risks assessment for vulnerable infra- structure and onshore and offshore oil and gas production sites
	water cycle		organizations and donors Non-governmental organizations, civil society	coastline	including potential longer-term risks related to income and labour disparities and some damage to infrastructure Land degradation, biodiversity	 Improve water supplies for local populations and minimize oil sector impacts on the environment and on income sources (fisheries, pastures and the others) Manage domestic migration and balance income distribution
					losses,natural and cultural heritage	

Hotspot	Security implications and risks related to climate change	Recommendations	Target group
Regional/tra	ansboundary hotspo	Dts	
The Aral Sea and coastline	Human health insecurity Food insecurity Water insecurity Livelihood insecurity due to poor water quality Land degradation, biodiversity losses,including loss of fisheries, natural and cultural heritage	 General Introduce additional and support current, practices and ongoing efforts to cut back on environmental migration, and maintain adequate living conditions Develop and implement comprehensive public awareness campaigns on climate security, adaptation measures and personal responsibility in the field of risk reduction 	Governmental institutions, local authorities, environmental agencies Particularly, ministries of agriculture, health care systems, hydro- meteorology, forest and water services International organizations and donors Non-governmental organizations, civil society

Note: Some recommendations in this table were selcted from the Outcome Statement of ENVSEC's Central Asia Regional Consultation Meeting, held in Bishkek, Kyrgyzstan, 6 October 2015, based on their assessed medium to high relevance of action on climate-related aspects

ON THE LINKS BETWEEN CLIMATE CHANGE AND SECURITY:

Adelphi, Chatman House, Cimera and OSCE. 2010. Shifting Bases, Shifting Perils. A Scoping Study on Security Implications of Climate Change in the OSCE Region and Beyond. Maas A. (lead author), Briggs Ch., Cheterian V., Fritzsche K., Lee B., Paskal C., Tänzler D., Carius A. < http://www.osce.org/eea/78356 >

Adelphi and OSCE. 2012. Climate Change and the Water-Energy-Agriculture Nexus in Central Asia. Scenario Report. Maas A., Issayeva G., Ruttinger L., Umirbekov A., Daussa R. (eds). < http://www.osce.org/eea/88202 >

Adelphi and German Federal Environment Agency (Umweltbundesamt). 2013. Adaptation to Climate Change for Peace and Stability. Strengthening of Approaches and Instruments as well as Promotion of Processes to Reduce the Security Risks Posed by Climate Change in the Context of Climate Change Adaptation. Tänzler D., Mohns T., Ziegenhagen K. (eds). < https://www.umweltbundesamt.de/ publikationen/adaptation-to-climate-change-for-peace-stability >

Bernauer, T., Siegfried, T. 2012. Climate Change and International Water Conflict in Central Asia. J. Peace Research (2012) 49-1, 227-239. Abstract: http://jpr.sagepub.com/content/49/1/227.abstract

E3G. 2011. Degrees of Risk. Defining a Risk Management Framework for Climate Security. Mabey N., Gulledge J., Finel B., and K. Silverthorne. < http://www.e3g.org/showcase/degrees-of-risk >

ON THE LINKS BETWEEN ENVIRONMENT AND SECURITY IN CENTRAL ASIA:

Environment and Security Initiative (ENVSEC): UN Environment, United Nations Development Programme (UNDP), Organization for Security and Co-operation in Europe (OSCE). 2003. Environment and Security. Transforming Risks into Co-operation. The case of Central Asia and South-Eastern Europe. < http://www.envsec.org/publications >

Environment and Security Initiative (ENVSEC): UN Environment, United Nations Development Programme (UNDP), United Nations Economic Commission for Europe (UNECE), Organization for Security and Co-operation in Europe (OSCE), Regional Environmental Centre (REC) and North Atlantic Treaty Organization (NATO). 2005. Environment and Security. Transforming Risks into Co-operation. The case of the Ferghana-Osh-Khujand area. < http://www.envsec.org/publications >

Environment and Security Initiative (ENVSEC): UN Environment, United Nations Development Programme (UNDP), United Nations Economic Commission for Europe (UNECE), Organization for Security and Co-operation in Europe (OSCE), Regional Environmental Centre (REC) and North Atlantic Treaty Organization (NATO). 2008. Environment and Security. Transforming Risks into Co-operation. The case of the Eastern Caspian Region. < http://www.envsec.org/publications >

Environment and Security Initiative (ENVSEC): UN Environment, United Nations Development Programme (UNDP), United Nations Economic Commission for Europe (UNECE), Organization for Security and Co-operation in Europe (OSCE), Regional Environmental Centre (REC) and North Atlantic Treaty Organization (NATO). 2011. Environment and Security in the Amu Darya River basin. < http://www.envsec.org/publications >

ON SOCIOECONOMIC AND GOVERNANCE ISSUES IN CENTRAL ASIA:

Asian Development Bank. 2010. Central Asia Atlas of Natural Resources < http://www.adb.org/publications/central-asia-atlas-natural-resources > and < caatlas.org >

Breu, Th. and Hurni, H., 2003. The Tajik Pamirs. Challenges of Sustainable Development in an Isolated Mountain Region. Centre for Development and Environment, University of Bern.

Centre for OSCE Research. Institute for Peace Research and Security Policy (CORE IFSH). 2012. Political Islam in Central Asia – Opponent or Democratic Partner? Seifert A. ed. http://mercury.ethz.ch/serviceengine/Files/ISN/167565/ipublicationdocument_ singledocument/66a25f41-4a54-422f-a99f-14f25523de7a/en/CORE+WP25_en.pdf

Collective Security Treaty Organization (CSTO). 2013. Decision on support for the Republic of Tajikistan to strengthen Afghan-Tajik border. Sochi, 23 September 2013 < http://www.odkb-csto.org >

Dukhovny V.A., Stulina G. 2008. Water and Food Security in Central Asia. Proceedings of the NATO Advanced Research Workshop on Socio-Economic Stability and Water Productivity in Central Asia, Tashkent, Uzbekistan, March 2008. Published by Springer in 2011.

Dukhovny V.A., Mirzaev N., Sokolov V. 2008. IWRM Implementation: Experiences with Water Sector Reforms in Central Asia. In: Central Asian Waters: Social, Economic, Environmental and Governance Puzzle. Rahaman, M. and Varis, O. (eds). Helsinki University of Technology.

http://www.wdrg.fi/wp-content/uploads/2011/12/Central_Asian_Waters-book.pdf

Dukhovny V.A. 2010. Current problems in irrigated agriculture in Central Asia and future solutions. Proceedings of the CAWA Symposium, Tashkent, Uzbekistan, November 2010. < http://www.cawa-project.net/system/files/attachment/book/20101119_DOC_Abstract-volume_ PRINT_en.pdf >

Food and Agricultural Organization of the United Nations (FAO). 2004. Fisheries in irrigation systems of arid Asia. Article by B. Kamilov. The Use of Irrigation Systems for Sustainable Fish Production in Uzbekistan, pp. 115-124 < ttp://ttp.fao.org/docrep/fao/007/y5082e/y5082e04.pdf >

Friedrich T. 2012. Presentation and report: Status, Challenges and Perspectives of Conservation Agriculture in Central Asian countries. Side-event "Save and Grow", FAO 28th Regional Conference for Europe, Baku, Azerbaijan, April 2012. < http://www.fao.org/fileadmin/ user_upload/Europe/documents/Events_2012/ERC_2012_-_Side_events/presentations/Conservation_Agriculture1_en.pdf >

International Center for Agricultural Research in the Dry Areas (ICARDA). Central Asia and Caucasus Regional Office in Tashkent. 2007. Sustainable Agricultural Practices in the Drought Affected Region of Karakalpakstan. Nurbekov A. (ed.). < http://cac-program.org/publications.asp >

International Labour Organization (ILO). Sub-regional Office for Eastern Europe and Central Asia. 2010. Migrant Remittances to Tajikistan. The Potential for Savings, Economic Investment and Existing Financial Products to Attract Remittances < http://www.ilo.org/public/english/ region/eurpro/moscow/info/publ/tajik_migr_remit_en.pdf >

Mamyrayimov, T. 2013. New Threats and Security Challenges in the post-Soviet space. Terrorism in Kazakhstan: Factors and Origins. J. Towards Peace and Security [In Russian: Пути к миру и безопасности], vol. 42, November 2013, published by the Russian Academy of Sciences, Institute of World Economy and International Relations (IMEMO RAN). < http://new.imemo.ru/files/File/magazines/puty_ miru/2013/Puty2013 November.pdf >

Munster A. and Bosch R. 2012. Growing Islamic Extremism in Central Asia and the Caucasus – Situation and Outlook. London: Chatham House. < http://www.worldwatchmonitor.org/research/reportcentralasiaislamicextremism.pdf >

Organization for Security and Co-operation in Europe. Office for Democratic Institutions and Human Rights (OSCE ODIHR). 2012. Social and Economic Inclusion of Women from Migrant Households in Tajikistan. Assessment Report. < http://www.osce.org/odihr/93637 >

Rashid A. 2008. The Resurgence of Central Asia. http://www.ahmedrashid.com/2008/06/17/the-resurgence-of-central-asia/

Wikipedia. 2013. Oralman [In Russian: Оралманы] < http://ru.wikipedia.org/wiki/оралманы >

World Bank. 2013. Migration and Remittances update, September 2013. http://go.worldbank.org/RR8SDPEHO0 and www.worldbank. org/migration

Zarifi, Kh. 2011. Tajikistan in the System of Regional Security of the OSCE region. Dushanbe: Irfon

GLOBAL AND REGIONAL ASSESSMENTS ON CLIMATE CHANGE, GLACIERS, WATER, ENERGY AND ENVIRONMENT:

Agaltseva, N. 2008. Prospective Change of the Central Asian Rivers Runoff with Glaciers Feeding under Different Climate Scenarios. J. Geophysical Research Abstracts, Vol. 10, EGU 2008-A-00464.

Arkhipov E., Arkhipov V. 2013. Forest Fire Dynamics and Post-fire Pine Forest Regeneration in Kazakhstan. Proceedings of the International Congress on Forest Fire and Climate Change: Challenges for Fire Management in Natural and Cultural Landscapes of Eurasia, Novosibirsk, Russia November 2013. < http://www.fire.uni-freiburg.de/GlobalNetworks/BalticRegion/31-Novosibirsk-Climate-Fire-Congress-2013-Poster-Arkhipov.pdf >

Bazhanova V. 2012. Fluctuation of Issyk-Kul Lake levels in the conditions of climate change. Bishkek: Institute of Water Problems and Hydropower, National Academy of Sciences of Kyrgyzstan.

Bogdetsky, V., Novikov, V., Hughes, G. 2012. Mining, Development and Environment in Central Asia:

Toolkit Companion with Case Studies. Zoï Environment Network, University of Eastern Finland, Gaia Group Oy < http://epublications.uef.fi/ pub/urn isbn 978-952-61-0934-3/urn isbn 978-952-61-0934-3.pdf >

Bolch, T., Peters, J., Pradhan, B., Yegorov, A., Buchroithner, M., Blagoveshchensky, V. 2011. Identification and monitoring of potentially dangerous glacial lakes in the northern Tien Shan. J. Natural Hazards 59(3): 1691-1714.

CAMP Alatoo and UNDP. 2013a. Climate Risk Assessment Guide - Central Asia. < http://cdkn.org/wp-content/uploads/2013/08/Climate-Risk-Assessment-Guide.pdf >

CAMP Alatoo and UNDP. 2013b. Kyrgyzstan Climate Risk Profile. < http://cdkn.org/wp-content/uploads/2013/08/Kyrgyzstan-Climate-Risk-Profile-Report.pdf >

Climate Doctrine of the Russian Federation. < http://kremlin.ru/acts/6365 >

Global threats to human water security and river biodiversity. C. Vorosmarty, P. McIntyre, M. Gessner, D. Dudgeon, A. Prusevich, P. Green, S. Glidden, S. Bunn, C.A. Sullivan, C. Reidy Liermann and P. Davies. 2010. Nature 467, 555-561 (30 September 2010)

Coordinating Committee on Hydrometeorology and Pollution Monitoring of the Caspian Sea (CASPCOM). 2012. General Catalogue of the Caspian Sea Level < http://www.caspcom.com/index.php?razd=sess&lang=2&sess=17&podsess=62 >

Gumilev L. 1972. Climate change and nomad migrations. J. Priroda, v 4, pp 44-52 [In Russian: Изменения климата и миграции кочевников. ПРИРОДА]

Eurasian Development Bank (EDB). 2009. Climate Change Impacts on Water Resources of Central Asia. http://www.eabr.org/general/upload/ docs/publication/analyticalreports/Full version of the Report 6.pdf

Hagg W. 2010. Climate Impact Study on Stream Flow. Application of a hydrological model to simulate present and future streamflow in the Panj and Vakhsh river basins. < http://cashmereforum.files.wordpress.com/2010/06/climate-impact-study-on-stream-flow.pdf >

Hoelzle M. and S. Wagner. 2010. Glacier Volume Changes in the Panj and Vakhsh Basins. Application of simple parameterizations to estimate past and future glacier change in the Panj and Vakhsh river basins. Report for FAO. < http://cashmereforum.files.wordpress. com/2010/06/glacier-volume-changes-in-the-panj-and-vakhsh-basins.pdf >

Immerzeel W., A. Lutz and P. Droogers, 2012. Climate Change Impacts on the Upstream Water Resources of the Amu Darva and Svr Darva River Basins, Technical report for Asian Development Bank study "Water and Adaptation Interventions in Central and West Asia". < http://www.futurewater.nl/wp-content/uploads/2012/03/Upstream Report FW web.pdf >

Institute of the global climate and ecology under the Russian Federal Service on Hydrometeorology and Environmental Monitoring and Russian Academy of Sciences. WMO's North Eurasia Climate Centre (NEACC). 2013. Annual Summary Report on Climate Features and Change in 2012 for the Territory of the Commonwealth of Independent States. < http://seakc.meteoinfo.ru/climatemonitoring >

Kotlyakov, V. and Severskiy, I. 2009. Glaciers of Central Asia: current situation, changes, and possible impact on water resources." In: Braun, L., Hagg, W., Severskiy, I., and Young, G. (eds). Assessment of Snow, Glacier and Water Resources in Asia. < http://www. indiaenvironmentportal.org.in/files/Glacier%20in%20Asia lowres.pdf > Koblenz: IHP/HWRP

National Aeronautics and Space Administration (NASA). 2014. Earth Observatory: 2013 Continued the Long-Term Warming Trend. Images by G. Schmidt and R. Simmon, based on data from the NASA Goddard Institute for Space Studies, Text by M. Carlowicz and M. Cabbage. Published on January 22, 2014 < http://earthobservatory.nasa.gov/IOTD/view.php?id=82918&src=eoa-iotd >

International Institute for Sustainable Development (IISD) and Adaptation Partnership. 2011. Review of Current and Planned Adaptation Action: Central Asia. Bizikova L., Hove H., Parry J. (eds).

< http://www.adaptationpartnership.org/system/files/resource/Central Asia Adaptation Action.pdf >

Intergovernmental Panel on Climate Change (IPCC). 2012. Managing the Risks of Extreme Events and Disasters to Advance Climate Change Adaptation. Field, C.B., Barros V., Stocker T., Qin D, Dokken D., Ebi K., Mastrandrea K., Mach K., Plattner G., Allen S., Tignor M., Midgley P. (eds.). A Special Report of Working Groups I and II of the Intergovernmental Panel on Climate Change. < https://www.ipcc.ch/ pdf/special-reports/srex/SREX Full Report.pdf >

Intergovernmental Panel on Climate Change (IPCC). 2013. Fifth Assessment Report. Climate Change: The Physical Science Basis. < http://www.climatechange2013.org >

Intergovernmental Panel on Climate Change (IPCC). 2014. Fifth Assessment Report. Climate Change 2014: Impacts, Adaptation, and Vulnerability. Part B: Regional Aspects. < http://www.ipcc.ch/pdf/assessment-report/ar5/wg2/WGIIAR5-PartB FINAL.pdf >

Iwata, Sh.. 2009. Mapping Features of Fedchenko Glacier, the Pamirs, Central Asia from Space. Geographical Studies №84. Rikkyo University, Japan < www.ehs.unu.edu/palm/file/get/8432 >

Kayumova D. 2013. Specificities of pregnancy conditions and reproductive health considering climate change impacts. Dushanbe: Irfon.

Khujanazarov T., Ichikawa Yu, Abdullaev I., Toderich K. 2012. Water Quality Monitoring and Geospatial Database Coupled with Hydrological Data of Zeravshan River. J. Arid Land Studies 22-1 (2012), 199-202.

Klein I., U. Gessner, C. Kuenzer, 2012. Regional land cover mapping and change detection in Central Asia using MODIS time-series. J. Applied Geography 35 (2012), 1-16.

Kulmatov, R., Opp, C., Groll, and Kulmatova M. 2013. Assessment of Water Quality of the Transboundary Zarafshan River in the Territory of Uzbekistan. J. Water Resources and Protection 5-1 (2013), 17-26. < http://www.scirp.org/journal/PaperDownload.aspx?paperID=27070 >

Lambrecht A., Ch. Mayer, V. Aizen, D. Floricioiu, A. Surazakov. 2012. The Fedchenko Glacier Evolution in the Pamir during Eight Decades < www.asiacryoweb.org/wiki/pub/Publications/PapersPrepared/Lambrecht_et_al_Fechenko_ice_thickness_submitted_2012.pdf >

Mannig B., Müller M., Starke E., Merkenschlager C., Mao W., Zhi X., Podzun R., Jacob D., and Paeth H. 2013. Dynamical Downscaling of Climate Change in Central Asia. J. Global and Planetary Change (110 A), pp 26-39. < http://www.sciencedirect.com/science/ iournal/09218181/110/part/PA >

National Geographic. 2008. National Geographic Visual Atlas of the World.

NNosenko, G., Kotlyakov, V. et al. 2009. Assessment of glacier changes in mountain regions of the Former Soviet Union using recent satellite data and historical data sets. Proceedings of the International Workshop on the Northern Eurasia High Mountain Ecosystems, Bishkek, Kyrgyzstan, September 8–15, 2009. < http://www.neespi.org/meetings/Bishkek 2009.htm >

Pamir-Alai Land Management (PALM). 2011. Strategy and Action Plan for Sustainable Land Management in the High Pamir and Pamir-Alai Mountains, Centre for Development and Environment, University of Bern, < http://www.cde.unibe.ch/userfiles/PALM SAP eng mini.pdf >

Russian Federal Service on Hydrometeorology and Environmental Monitoring (ROSHYDROMET). 2005. Background Material. Strategic Forecast of Climate Change Impacts on the Economic Sectors of the Russian Federation till 2010-2015. Bedritsky A. (ed.).

Russian Federal Service on Hydrometeorology and Environmental Monitoring (ROSHYDROMET). 2008. Assessment Report on Climate Change and Its Consequences in the Russian Federation. Meleshko V. and S. Semenov (eds.). < http://climate2008.igce.ru/v2008/htm/ index00.htm >

Russian Federal Service on Hydrometeorology and Environmental Monitoring. WMO's North Eurasia Climate Centre (NEACC). 2012. Caspian Sea Level in 2011 and Forecast till 2016. < http://seakc.meteoinfo.ru/forecast/68--2016-/246--2016- >

Schluter, M., Khasankhanova, G., Talskikh V., Taryannikova R., Agaltseva N., Joldasova I., Ibragimov R., Abdullaev U. 2013. Enhancing resilience to water flow uncertainty by integrating environmental flows into water management in the Amu Darya River. J. Global and Planetary Change (110 A), pp 114-129 < http://www.sciencedirect.com/science/journal/09218181/110/part/PA >

Scientific Information Centre of the Interstate Commission for Water Co-ordination (SIC ICWC). 2008. Climatic Changes and Their Impact on Water Resources of Chirchik-Ahangaran Hydrological Area. Prof. Dukhovny V.A. (ed). < http://www.cawater-info.net/rivertwin/ documents/pdf/climate e.pdf >

Shaumarov, M., Toderich K., Shuyskaya E., Ismail S., Radjabov T., Kozan O. 2012. Participatory Management of Desert Rangelands to Improve Food Security and Sustain the Natural Resource Base in Uzbekistan. In V. Squires (ed.), Rangeland Stewardship in Central Asia. Springer: Berlin.

Shiklomanov, A. 1999. World Water Resources and Their Use. A joint publication of the State Hydrological Institute of Russia (SHI) and UNESCO International Hydrological Programme. < http://webworld.unesco.org/water/ihp/db/shiklomanov/ >

Shiklomanov, A. 2009. Hydrological change in the mountainous and downstream regions of Central Asia. Proceedings of the International Workshop on the Northern Eurasia High Mountain Ecosystems, Bishkek, Kyrgyzstan, September 8–15, 2009. < http://www.neespi.org/ meetings/Bishkek 2009.htm >

Savoskul, O., Smakhtin, V. 2013a. Glacier Systems and Seasonal Snow Cover in Six Major Asian River Basins: Water Storage Properties under Changing Climate. International Water Management Institute (IWMI). Research Report #149. < http://www.iwmi.cgiar.org/ Publications/IWMI Research Reports/PDF/PUB149/RR149.pdf >

Savoskul. O., Smakhtin, V. 2013b. Glacier Systems and Seasonal Snow Cover in Six Major Asian River Basins: Hydrological Role under Changing Climate. International Water Management Institute (IWMI). Research Report #150. < http://www.iwmi.cgiar.org/Publications/ IWMI Research Reports/PDF/PUB150/RR150.pdf >

Scott P., Delage F., Chung Ch., Kociuba G. Keay K. 2013. Robust twenty-first-century projections of El Niño and related precipitation variability. Nature (502), 541-545 (24 October 2013). < http://dx.doi.org/10.1038/nature12580 >

Small Arms Survey (SAS). 2012. Unplanned Explosions at Munitions Sites. Research Note #6. http://www.smallarmssurvey.org/fileadmin/ docs/H-Research Notes/SAS-Research-Note-6.pdf

Stucki, V., Wegerich, K., Rahaman, M. M. and Varis, O. (eds.). 2013. Water and Security in Central Asia: Solving a Rubik's Cube. UK: Routledge Torgoev I., Aleshin U., Erochin S. 2013. Evolution of the Petrov glacier and lake in Tien Shan and outburst risk assessment. J. Ice and

Snow (2), Institute of Geography, Russian Academy of Sciences.

UN Department of Economic and Social Affairs (UN DESA). 2012. World Population 2012. < http://www.un.org/en/development/desa/ population/publications/index.shtml >

United Nations Development Programme (UNDP). 2011. Natural Disaster Risks in Central Asia: A Synthesis. M. Thurman (ed.) < http://europeandcis.undp.org/uploads/public1/files/vulnerability/Senior%20Economist%20Web%20site/CA Disaster Risks - MT -D5 11 04.pdf >

United Nations Economic Commission for Europe (UNECE). 2011. Second Assessment of Transboundary Rivers, Lakes and Groundwater. < http://www.unece.org/?id=26343 >

United Nations Economic Commission for Europe (UNECE). 2013a. Report and Proceedings of the Regional Meeting on Environment and Hydrology Co-operation between Afghanistan and Tajikistan. Dushanbe, Tajikistan, March 2013. < http://www.unece.org/fileadmin/ DAM/env/water/documents/REPORT_Dushanbe_TJK_AFG_Mar2013_with_ANNEX-1.pdf >

United Nations Economic Commission for Europe (UNECE). 2013b. Report and Proceedings of the Regional seminar on poverty measurement, Geneva, December 2013. Presentations and reports of Kazakhstan, Kyrgyzstan and Tajikistan. < http://www.unece.org/ stats/documents/2013.12.poverty.html >

United Nations Economic Commission for Europe (UNECE), 2014. Climate Change Vulnerability and Adaptation in the Chu-Talas basin. DRAFT REPORT

United Nations Educational, Scientific and Cultural Organization (UNESCO). 2006. The 2rd United Nations World Water Development Report: Water, a Shared Responsibility. < http://www.unesco.org/new/en/natural-sciences/environment/water/wwap/wwdr/wwdr2-2006/ downloads-wwdr2/ >

United Nations Educational, Scientific and Cultural Organization (UNESCO). 2009. The 3rd United Nations World Water Development Report: Water in a Changing World. < http://www.unesco.org/new/en/natural-sciences/environment/water/wwap/wwdr/wwdr3-2009/ downloads-wwdr3/ >

United Nations Educational, Scientific and Cultural Organization (UNESCO). 2012. The 4th United Nations World Water Development Report: Managing Water under Uncertainty and Risk. < http://www.unesco.org/new/en/natural-sciences/environment/water/wwap/wwdr/ wwdr4-2012/ >

United Nations Educational, Scientific and Cultural Organization (UNESCO), Central Asia Office, 2013. Ecological migration and its effects on social policies in Kyzylorda Province of Kazakhstan. Nee V., Tonkobaeva A., Ilyasova A. eds.

UN Environment and Interstate Commission on Sustainable Development (ICSD). 2006. Appraisal Reports on Priority Ecological Problems in Central Asia. < http://www.ekh.unep.org/files/priority_en.pdf >

UN Environment 2005. Severskiy, I., Chervanyov, I., Ponomarenko, Y., Novikova, N.M., Miagkov, S.V., Rautalahti, E. and D. Daler. Aral Sea, GIWA Regional assessment #24. University of Kalmar, Sweden. < http://www.unep.org/dewa/giwa/areas/reports/r24/giwa_regional_ assessment_24.pdf >

University of Central Asia, Zoï Environment Network, Mountain Partnership, GRID-Arendal. 2012. Sustainable Mountain Development. From Rio 1992 to 2012 and beyond. Central Asia Mountains. G. Hughes, ed. < http://msrc.ucentralasia.org/events.asp?Nid=355 >

University of Central Asia. Mountain Societies Research Initiative. 2013. Sustainable Land Management in Kyrgyzstan and Tajikistan: A Research Review. Shigaeva J., Wolfgramm B., Dear Ch. (eds.). < http://www.ucentralasia.org/downloads/web-UCA-MSRI-BP2-Sustainable%20Land%20Management.pdf >

Unger-Shayesteh K., Vorogushyn S., Farinotti D., Gafurov A., Duethmann D., Mandychev, A. Merz B. 2013. What do we know about past changes in the water cycle of Central Asian headwaters? A review. J. Global and Planetary Change (110 A), pp 4-25. < http://www. sciencedirect.com/science/journal/09218181/110/part/PA >

U.S. Department of State's Bureau of Political-Military Affairs (US DS BPMA). 2010. Dangerous Depots: The Growing Humanitarian Problem Posed by Aging and Poorly Maintained Munitions Storage Sites. < http://rasrinitiative.org/pdfs/Dangerous-Depots-Factsheets-English.pdf >

Vilesov E., Gorbunov A., Morozova V., Severskiy E. 2006. Degradation of Glacier Area and Cryogenesis of Modern Moraines in the Northern Tien Shan. J. Earth Cryosphere (10-1), pp 69-73, Novosibirsk < http://www.izdatgeo.ru/pdf/krio/2006-1/69.pdf >

Vilesov E., Seversky I. 2013. Glaciers degradation in Dzungarian Alatau in the second half of 20th century. J. Ice and Snow (2), Institute of Geography, Russian Academy of Sciences (IGRAN).

World Bank. 2009. Adapting to Climate Change in Europe and Central Asia. http://siteresources.worldbank.org/ECAEXT Resources/ 258598-1243892418318/ECA CCA Full Report.pdf

World Bank. Social Development Unit. Sustainable Development Network (World Bank SDU SDN). 2011. Mapping Vulnerability to Climate Change. Heltberg R., Bonch-Osmolovskiy M. eds. < http://elibrary.worldbank.org/doi/pdf/10.1596/1813-9450-5554 >

World Bank. Assessment Studies for Proposed Rogun Hydropower Project in Tajikistan < http://www.worldbank.org/en/region/eca/brief/ rogun-assessment-studies >

Zoï Environment Network (Zoi) and UNECE. 2013. Visual Atlas of Environment and Hydrology Co-operation. Afghanistan and Tajikistan. < http://www.zoinet.org/web/publications >

Zoï Environment Network (Zoi). 2009. Climate Change in Central Asia: A Visual Synthesis. V. Novikov, O. Simonett and Ch. Berthiaume. < http://www.zoinet.org/web/publications >

Zoï Environment Network (Zoi). 2012. Biodiversity in Central Asia: A Visual Synthesis. A. Kirby, V. Novikov and O. Simonett. < http://www. zoinet.org/web/publications >

Zoï Environment Network (Zoi). 2013. Waste and Chemicals in Central Asia: A Visual Synthesis. V. Novikov, O. Simonett, A. Kirby, G. Hughes and G. Eigenmann. < http://www.zoinet.org/web/publications >

COUNTRY-SPECIFIC CLIMATE CHANGE INFORMATION AND THE UNFCCC NATIONAL COMMUNICATIONS:

Environmental Protection Agency. < http://unfccc.int/resource/docs/natc/afgnc1.pdf >

Ministry of Environmental Protection. < http://unfccc.int/resource/docs/natc/kaznc2e.pdf >

nc kazakhstan engl[1].pdf >

Kyrgyzstan's Second National Communication to the United Nations Framework Convention on Climate Change (KYR SNC). 2009. State Agency for Environmental Protection and Forestry under the Government of the Kyrgyz Republic. < http://unfccc.int/re-source/docs/natc/ kyrnc2e.pdf >

Tajikistan's National Action Plan on Climate Change Mitigation (TJK NAP). 2003. Main Administration on Hydrometeorology and Environmental Monitoring under the Ministry for Nature Protection of the Republic Tajikistan. < http://unfccc.int/resource/docs/nap/ tainap01e.pdf >

Tajikistan's Second National Communication to the United Nations Framework Convention on Climate Change (TJK SNC). 2008. Agency on Hydrometeorology, the Committee for Environmental Protection under the Government of the Republic of Tajikistan. < http://unfccc.int/ resource/docs/natc/tainc2.pdf >

Tajikistan's State Programme on glacier research and conservation for 2010-2030. 2010. Government of Tajikistan.

Tajikistan's Pilot Programme for Climate Resilience (PPCR). 2011a. Improving the Climate Resilience of Tajikistan's Hydropower Sector. Final Report. < http://www.ppcr.tj >

Tajikistan's Pilot Programme for Climate Resilience (PPCR). 2011b. Climate Resiliency for Natural Resources Investments. Final Report. < http://www.ppcr.tj >

Turkmenistan's Second National Communication to the United Nations Framework Convention on Climate Change (TKM SNC). 2010. Ministry of Nature Protection of Turkmenistan. < http://unfccc.int/resource/docs/natc/tkmnc2.pdf >

Turkmenistan's National Climate Change Strategy. 2012. Government of Turkmenistan.

Uzbekistan's Second National Communication under the United Nations Framework Convention on Climate Change (UZB SNC). 2008. Centre of Hydrometeorological Service under the Cabinet of Ministers of the Republic of Uzbekistan. < http://unfccc.int/resource/docs/ natc/uzbnc2e.zip

ADDITIONAL COUNTRY INFORMATION:

Government of the Islamic Republic of Afghanistan (Gov Afg). 2008. Afghanistan National Development Strategy. Water Resource Management Strategy 2007-2012.

Government of the Republic of Tajikistan (Gov Taj). 2013. Resolution of the Government, N474, 2 November 2013 "On mid-term plan of relocation of the ecological migrants in Tajikistan 2014-2016".

Kazakhstan's Concept of Transition to Green Economy. 2013. Approved by the Decree of the President of the Republic of Kazakhstan, N557, May 30, 2013. < http://www.eco.gov.kz/files/Concept_En.pdf >

President of Kazakhstan. 2009. The Address of President Nursultan Nazarbayev on non-proliferation policy, on 18 June 2009. < http://www. kazembassy.org.uk/nonproliferation_policy_of_kazakhstan.html >

UN Environment and National Environmental Protection Agency of the Islamic Republic of Afghanistan (NEPA). 2009. Afghanistan: National capacity needs self-assessment for global environmental management (NCSA) and National adaptation programme of action for climate change (NAPA). Final Report. < http://unfccc.int/resource/docs/napa/afg01.pdf >

- Afghanistan's Initial National Communication to the United Nations Framework Convention on Climate Change (AFG INC) 2013. National
- Kazakhstan's Second National Communication under the United Nations Framework Convention on Climate Change (KAZ SNC). 2009.
- Kazakhstan's Third-Sixth National Communication to the United Nations Framework Convention on Climate Change (KAZ TSNC). 2013. Ministry of Environment and Water Resources. < http://unfccc.int/files/national reports/annex i natcom/submitted natcom/application/pdf/

United Nations Development Programme in Kyrgyzstan (UNDP Kyrgyzstan). 2002. Human Development in Mountain Regions of Kyrgyzstan. < http://hdr.undp.org/en/content/human-development-mountain-regions-kyrgyzstan >

United Nations Development Programme in Tajikistan (UNDP Tajikistan). 2012. Poverty in the Context of Climate Change in Tajikistan. < http://hdr.undp.org/en/content/poverty-context-climate-change-tajikistan >

INPUTS FROM NATIONAL AND REGIONAL CONSULTATIONS ON CLIMATE CHANGE AND SECURITY:

National climate change and security consultations in Turkmenistan, Ashgabat, 29-30 January 2014 National climate change and security consultations in Kyrgyzstan, Bishkek, 18 March 2014 National climate change and security consultations in Kazakhstan, Almaty, 28 March 2014 National climate change and security consultations in Tajikistan, Dushanbe, 31 March 2014

ON-LINE NEWS:

Asia Plus. 2014. Tajik News Agency. Nearly 4.2 bln USD remitted to banks in Tajikistan in 2013. February 4, 2014. < http://news.tj/en/news/ nearly-42-bln-usd-remitted-banks-taiikistan-2013 >

Azattyk Radio. 2013. Number of Chinese migrants to Kyrgyzstan is growing. November 11, 2013. Article by Bakyt Asanov < http://rus. azattyk.org/content/kyrgyzstan_china_migrants/25164009.html >

BBC News. 2013. Central Asia concerns over US pullout from Afghanistan. October 5, 2013, article by Ahmed Rashid http://www.bbc. co.uk/news/world-asia-24397109

Eurasianet. 2010. Kyrgyz Energy Transparency Initiative Promises to Reform Troubled Sector. August 2, 2010, article by David Trilling < http://www.eurasianet.org/node/61653 >

Eurasianet. 2014. Kyrgyzstan-Tajikistan: What's Next After Border Shootout? January 13, 2014, article by David Trilling < http://www. eurasianet.org/node/67934 >

Financial Times. 2014. Central Asian states must unite to halt the spread of Jihadism, January 20, 2014, article by Ahmed Rashid. < http:// www.ft.com/cms/s/0/457d3c1a-7eb0-11e3-8642-00144feabdc0.html >

Rossiyskaya Gazeta (RG). 2010. Turkmen authorities conduct investigations on explosions in Abadan, July 10, 2010 < http://www. rg.ru/2011/07/10/turkmenia-anons.html >

UN Environment News. 2013. Keynote address by Christiana Figueres, Executive Secretary UNFCCC at the International Coal and Climate Summit, Warsaw, Poland, November 2013. < http://www.unep.org/newscentre/Default.aspx?DocumentID=2754&ArticleID=9703 >

ON-LINE DATABASES AND INFORMATION SOURCES:

Central Asia Environment and Sustainable Development portal < http://www.caresd.net >

Central Asia Interstate Sustainable Development Commission < http://www.ecoportalca.kz/ >

Central Asia Environmental Monitoring Information portal < http://aralbasin.net >

Central Asia Water Information portal < http://www.cawater-info.net >

Climate Wizard. Interactive web tool developed by The Nature Conservancy, The University of Washington and The University of Southern Mississippi < http://www.climatewizard.org >

German Federal Institute of Hydrology. Global Runoff Data Centre < http://www.bafg.de/cln_031/nn_294112/GRDC/EN/02_ Services/022_GIS_20Layers/gislayers_node.html?_nnn=true >

Food and Agriculture Organization of the United Nations Statistics (AQUASTAT) < http://www.fao.org/nr/water/aquastat/gis/index2.stm >

Food and Agriculture Organization of the United Nations Statistics (FAOSTAT) < http://faostat.fao.org >

Food and Agriculture Organization of the United Nations Statistics Land Degradation Assessment (LADA) < www.fao.org/nr/land/ degradation/en/ >

Global irrigated areas, dataset of the Goethe University, Frankfurt-on-the-Main, Germany < http://www.geo.uni-frankfurt.de/ipg/ag/dl/ datensaetze/index.html >

Global Environmental Facility (GEF) < http://www.thegef.org >

Global Water Systems Project datasets < http://wiki.gwsp.org/joom/index.php?option=com_content&task=blogcategory&id=34&Itemid=63 > Intergovernmental Panel on Climate Change (IPCC) < www.ipcc.ch > LandScan Global Population Database 2007, Oak Ridge National Laboratory < www.ornl.gov/sci/landscan > NASA Visible Earth < http://visibleearth.nasa.gov > NASA Goddard Institute for Space Studies < data.giss.nasa.gov > Rivers in Crisis database < http://www.riverthreat.net >

Small Arms Survey (SAS) < http://www.smallarmssurvey.org > Transboundary Water Management in Central Asia ("Water Unites") < http://waterca.org > United Nations Framework Convention on Climate Change (UNFCCC) < http://unfccc.int > United Nations Millennium Development Goals Indicators (UN MDGI) < http://mdgs.un.org/unsd/mdg/Data.aspx > United Nations Sustainable Development Knowledge Platform < http://sustainabledevelopment.un.org/ > US Census Bureau International Programme (USCB IDB). International database < http://www.census.gov/population/international/data/ idb/informationGateway.php >

World Food Programme (WFP) food security < http://www.wfp.org > World Bank Development Indicators (WDI) < http://publications.worldbank.org/WDI/ > Worldwide Governance Indicators (WGI) < www.govindicators.org >

CLIMATE CHANGE AND SECURITY PROJECT PARTNER WEBSITES:

Environment and Security Initiative (ENVSEC Initiative) < http://www.envsec.org > UN Environment < http://www.unep.org >

United Nations Economic Commission for Europe (UNECE) < http://www.unece.org/env/welcome > United Nations Development Programme (UNDP) < http://www.undp.org > Organization for Security and Co-operation in Europe (OSCE) < http://www.osce.org > Regional Environmental Center for Central and Eastern Europe (REC) < www.rec.org > GRID-Arendal < http://www.grida.no >

Zoï Environment Network < http://www.zoinet.org >

LIST OF VISUALS

GRAPHICS

Figure 1: Valuable natural resources and conflicts	19
Figure 2: Geopolitical influences on Central Asia in the context of climate change and security	20
Figure 3: Migration and displacement	25
Figure 4: Protected areas and migratory species	30
Figure 5: Agriculture, fisheries and land use	32
Figure 6: Energy Sources	34
Figure 7: Annual average temperature change, 1976-2012	39
Figure 8: Annual average precipitation change, 1976-2012	40
Figure 9: Climate change actions and regional environmental co-operation	55
Figure 10: Climate change and security hotspots	59
Figure 11: Ferghana Valley	60
Figure 12: Insecurity in the mountains	61
Figure 13: Climate and geological risk in the mountains	62
Figure 14: Hydropower developments in the mountains	65
Figure 15: Zarafshan river basin	67
Figure 16: Ili River and Lake Balkhash	69
Figure 17: Chu and Talas river basin	70
Figure 18: Caspian Sea: climate change, disasters, desertification	72
Figure 19: Climate change and security concerns in Kazakhstan	74
Figure 20: Climate change and security concerns in Kyrgyzstan	75
Figure 21: Climate change and security concerns in Tajikistan	77
Figure 22: Climate change and security concerns in Turkmenistan	78
Figure 23: Climate change and security concerns in Uzbekistan	79
TABLES	

Table 1: Summary of climate change and security hotspots	80
Table 2: Climate change and security issues and recommendations in the Central Asia Region	87

LIST OF VISUALS 103

WITH FUNDING FROM



